

Bristol Parks Neighbourhoods

**Byelaws: Fishing** 

Designated Areas.

#### Legend

Byelaw Sites

Byelaws - Designated Fishing Areas

The provision of information by Bristol City Council does not imply a right to reproduce or commercially exploit such information without the Council's express prior written permission. Reproduction or commercial exploitation of information provided by the Council without its express permission may be an infringement of copyright.

The council is unable to grant permission to reproduce or re-use any material that is the property of third parties. Permission to reproduce or re-use such material must be obtained from the copyright holders.

Blom Pictometry 2012



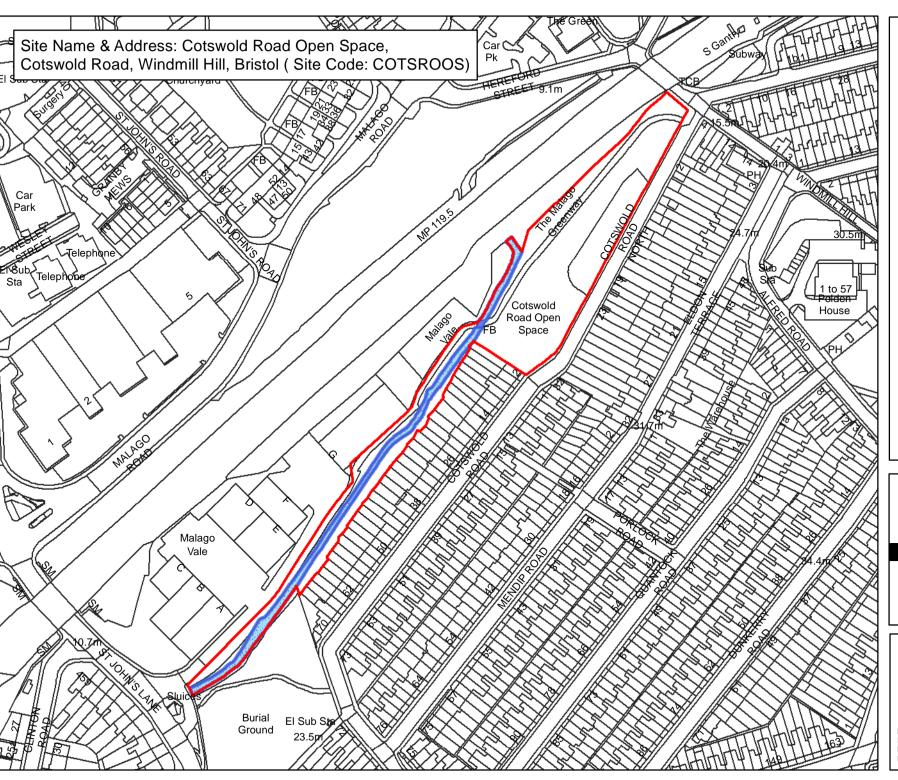
© Crown Copyright and database right 2017. Ordnance Survey 100023406.

## **BRISTOL PARKS SERVICE**

Scale: @A4 1:6,820 Date: 23/01/2017



NEIGHBOURHOODS DIRECTORATE



**Bristol Parks** Neighbourhoods

**Byelaws: Fishing** 

Designated Areas.

### Legend



Byelaw Sites

Byelaws - Designated Fishing Areas

The provision of information by Bristol City Council does not imply a right to reproduce or commercially exploit such information without the Council's express prior written permission. Reproduction or commercial exploitation of information provided by the Council without its express permission may be an infringement of

The council is unable to grant permission to reproduce or re-use any material that is the property of third parties. Permission to reproduce or re-use such material must be obtained from the copyright holders.



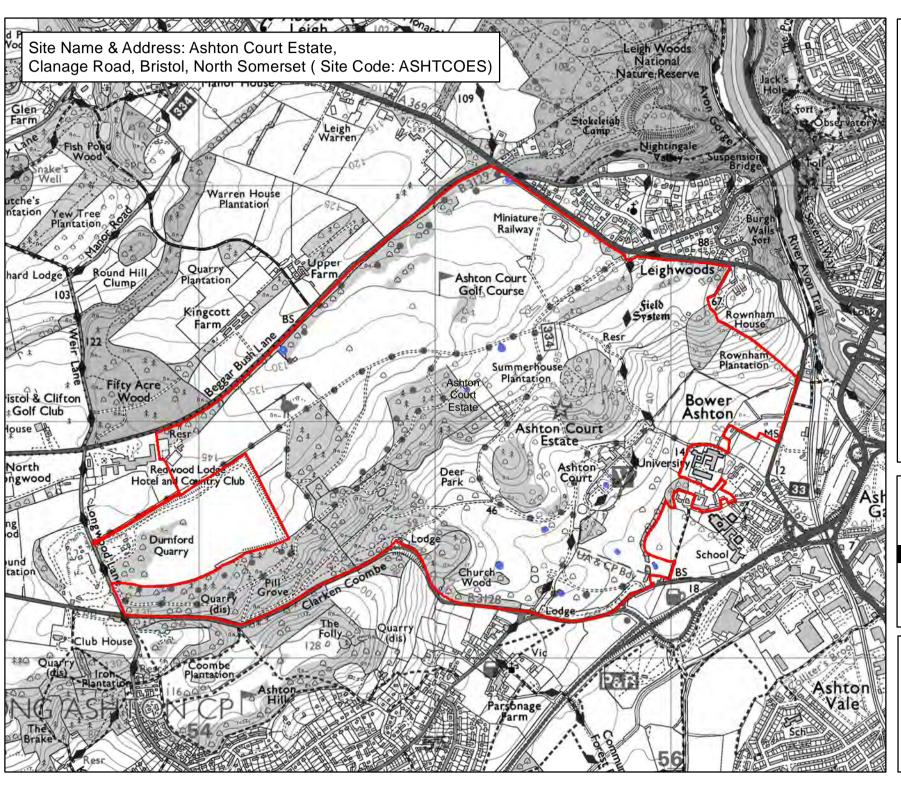
© Crown Copyright and database right 2017. Ordnance Survey 100023406.

### **BRISTOL PARKS SERVICE**

Scale: @A4 1:2,020 Date: 23/01/2017



**NEIGHBOURHOODS** 



Bristol Parks Neighbourhoods

Byelaws: Fishing

Designated Areas.

#### Legend

В

Byelaw Sites

Byelaws - Designated Fishing Areas

The provision of information by Bristol City Council does not imply a right to reproduce or commercially exploit such information without the Council's express prior written permission. Reproduction or commercial exploitation of information provided by the Council without its express permission may be an infringement of conviolit.

The council is unable to grant permission to reproduce or re-use any material that is the property of third parties.

Permission to reproduce or re-use such material



© Crown Copyright and database right 2017. Ordnance Survey 100023406.

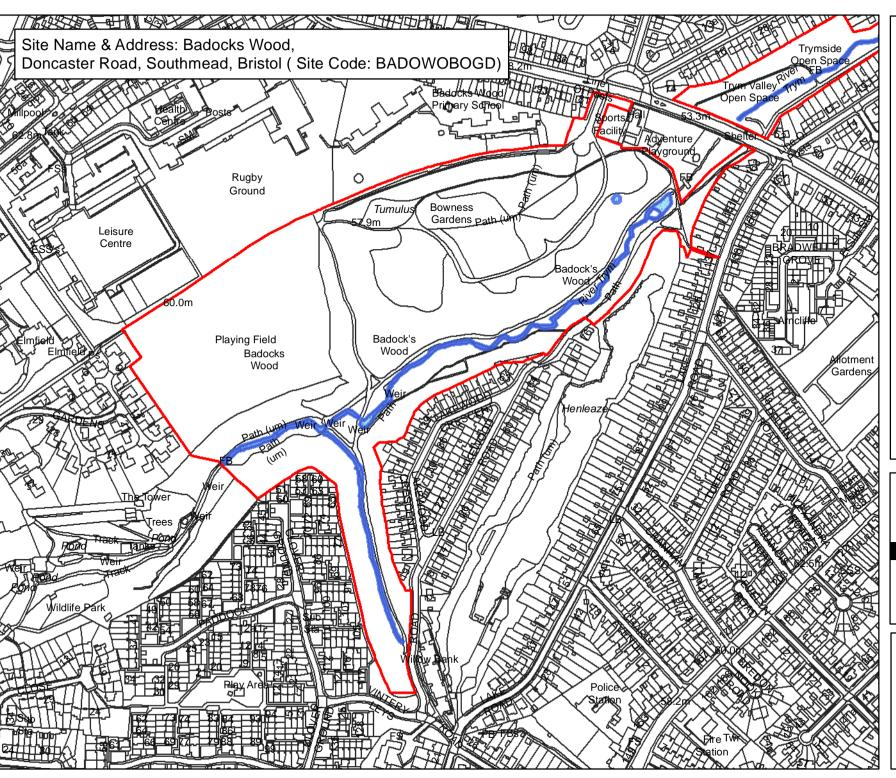
### **BRISTOL PARKS SERVICE**

Scale: @A4 1:16,030 Date: 23/01/2017



NEIGHBOURHOODS DIRECTORATE

Bristol Parks Service St AnnesHouse PO Box 3176 Phone: 0117 922 3719 Phone: bristol City Council bristol Br3 9FS www.bristol.gov.uk/parks



Bristol Parks Neighbourhoods

Byelaws: Fishing

Designated Areas.

#### Legend



Byelaw Sites

Byelaws - Designated Fishing Areas

The provision of information by Bristol City Council does not imply a right to reproduce or commercially exploit such information without the Council's express prior written permission. Reproduction or commercial exploitation of information provided by the Council without its express permission may be an infringement of copyright.

The council is unable to grant permission to reproduce or re-use any material that is the property of third parties. Permission to reproduce or re-use such material must be obtained from the copyright holders.

© Blom Pictometry 2012



© Crown Copyright and database right 2017. Ordnance Survey 100023406.

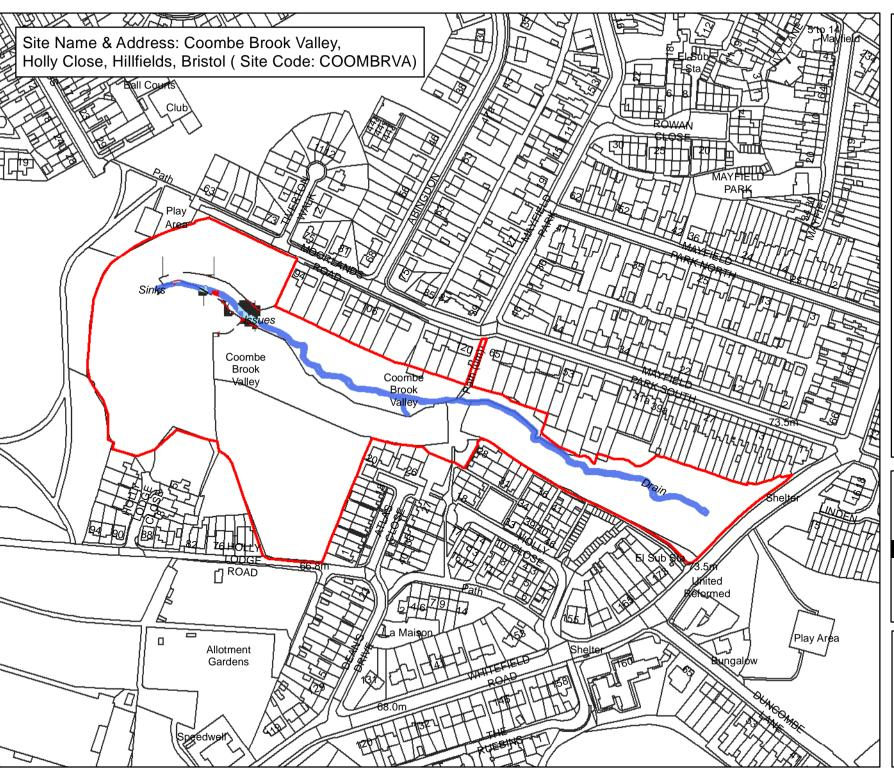
### **BRISTOL PARKS SERVICE**

Scale: @A4 1:3,980 Date: 23/01/2017



NEIGHBOURHOODS DIRECTORATE

Bristol Parks Service St AnnesHouse PO Box 3176 Phone: 0117 922 3719 Pistol City Council bristol BS3 9FS www.bristol.gov.uk/parks



Bristol Parks Neighbourhoods

Byelaws: Fishing

Designated Areas.

### Legend



Byelaw Sites



Byelaws - Designated Fishing Areas

The provision of information by Bristol City Council does not imply a right to reproduce or commercially exploit such information without the Council's express prior written permission. Reproduction or commercial exploitation of information provided by the Council without its express permission may be an infringement of copyright.

The council is unable to grant permission to reproduce or re-use any material that is the property of third parties.

Permission to reproduce or re-use such material must be obtained from the copyright holders.

© Blom Pictometry 2012



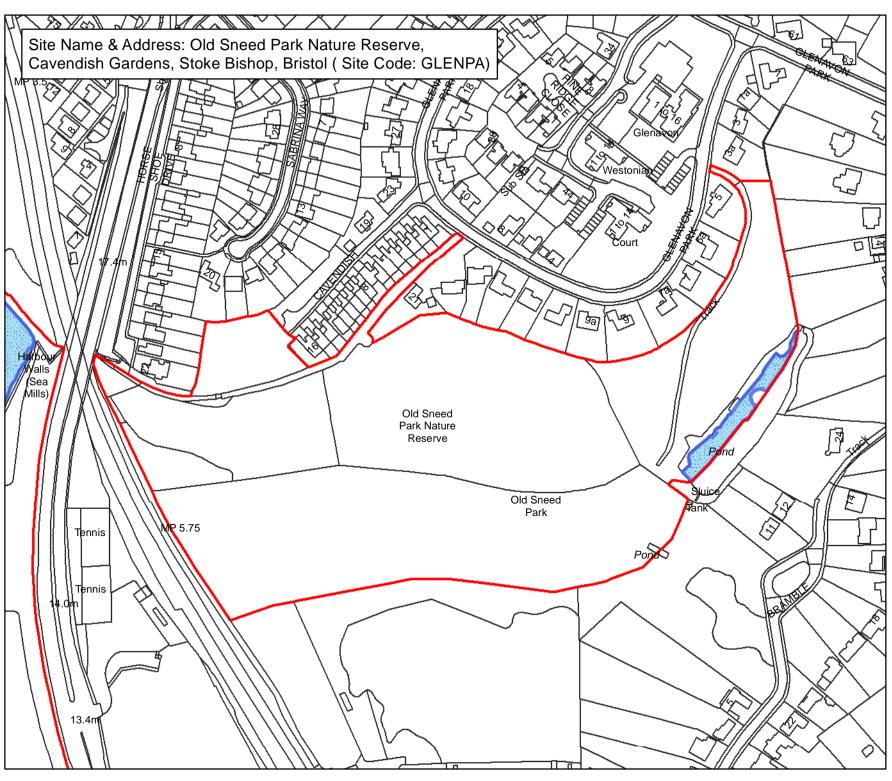
© Crown Copyright and database right 2017. Ordnance Survey 100023406.

## **BRISTOL PARKS SERVICE**

Scale: @A4 1:2,520 Date: 23/01/2017



NEIGHBOURHOODS DIRECTORATE



Bristol Parks Neighbourhoods

Byelaws: Fishing

Designated Areas.

### Legend



Byelaw Sites

Byelaw Sites

Byelaws - Designated Fishing Areas

The provision of information by Bristol City Council does not imply a right to reproduce or commercially exploit such information without the Council's express prior written permission. Reproduction or commercial exploitation of information provided by the Council without its express permission may be an infringement of copyright.

The council is unable to grant permission to reproduce or re-use any material that is the property of third parties.

Permission to reproduce or re-use such material must be obtained from the copyright holders.

© Blom Pictometry 2012



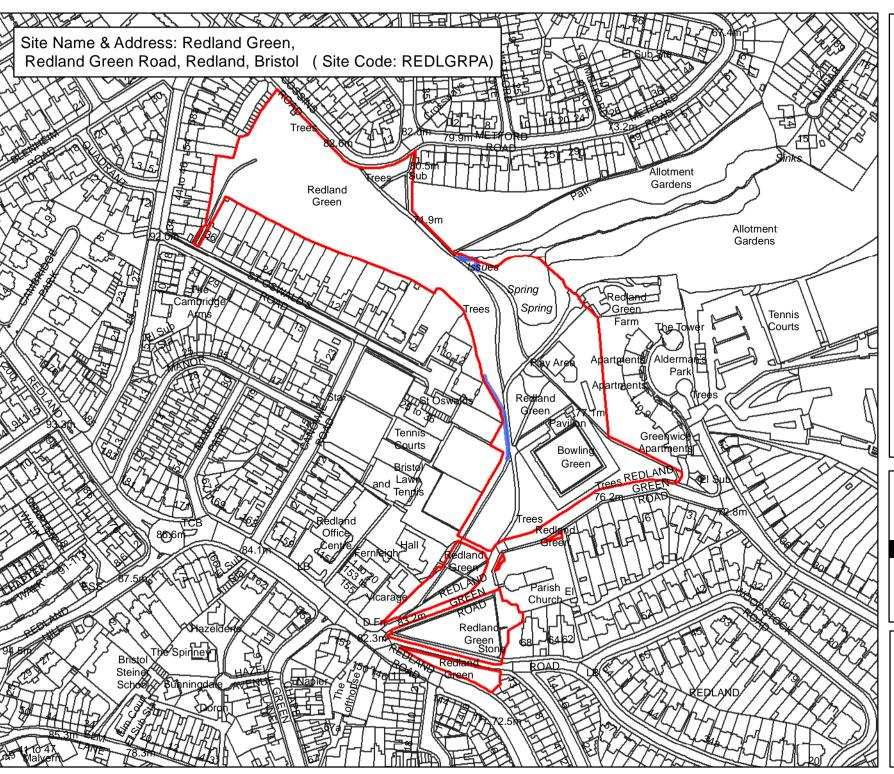
© Crown Copyright and database right 2017. Ordnance Survey 100023406.

## **BRISTOL PARKS SERVICE**

Scale: @A4 1:2,450 Date: 23/01/2017



NEIGHBOURHOODS DIRECTORATE



Bristol Parks Neighbourhoods

Byelaws: Fishing

Designated Areas.

#### Legend



Byelaw Sites



Byelaws - Designated Fishing Areas

The provision of information by Bristol City Council does not imply a right to reproduce or commercially exploit such information without the Council's express prior written permission.

Reproduction or commercial exploitation of information provided by the Council without its express permission may be an infringement of copyright.

The council is unable to grant permission to reproduce or re-use any material that is the property of third parties.

Permission to reproduce or re-use such material

© Blom Pictometry 2012



© Crown Copyright and database right 2017. Ordnance Survey 100023406.

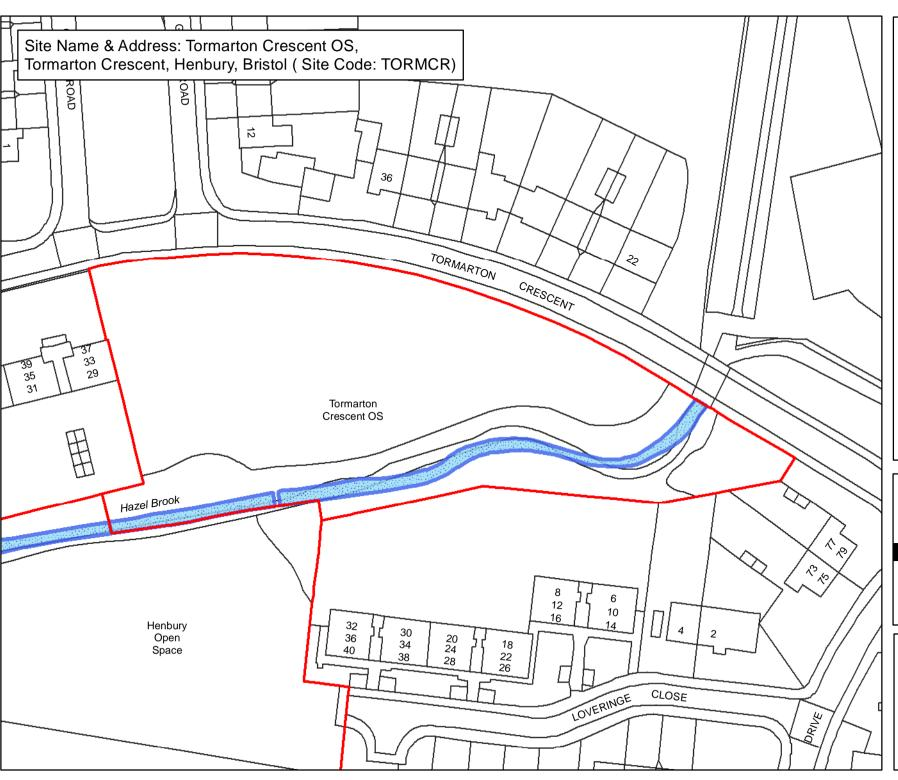
## **BRISTOL PARKS SERVICE**

Scale: @A4 1:2,990 Date: 23/01/2017



NEIGHBOURHOODS DIRECTORATE

Bristol Parks Service St AnnesHouse PO Box 3176 Phone: 0117 922 3719 Pistol City Council bristol BS3 9FS www.bristol.gov.uk/parks



Bristol Parks Neighbourhoods

Byelaws: Fishing

**Designated Areas.** 

## Legend



Byelaw Sites

Byelaws - Designated Fishing Areas

The provision of information by Bristol City Council does not imply a right to reproduce or commercially exploit such information without the Council's express prior written permission. Reproduction or commercial exploitation of information provided by the Council without its express permission may be an infringement of copyright.

The council is unable to grant permission to reproduce or re-use any material that is the property of third parties.

Permission to reproduce or re-use such material must be obtained from the copyright holders.

iust be obtained from the copy

© Blom Pictometry 2012



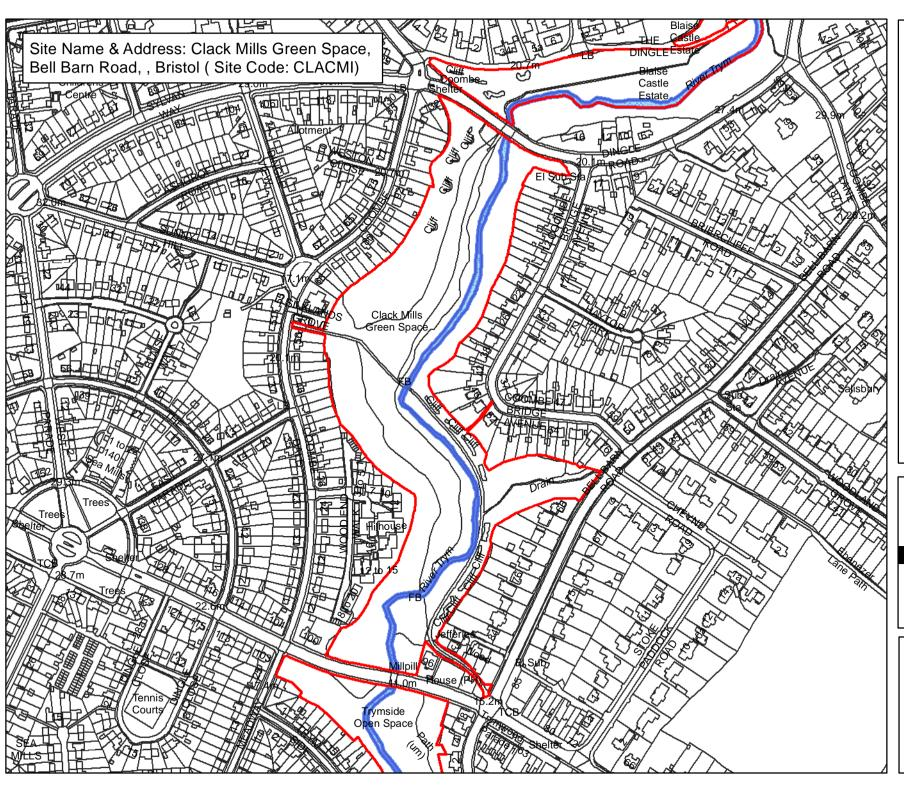
© Crown Copyright and database right 2017. Ordnance Survey 100023406.

## **BRISTOL PARKS SERVICE**

Scale: @A4 1:740 Date: 23/01/2017



NEIGHBOURHOODS DIRECTORATE



Bristol Parks Neighbourhoods

Byelaws: Fishing

Designated Areas.

### Legend



Byelaw Sites



Byelaws - Designated Fishing Areas

The provision of information by Bristol City Council does not imply a right to reproduce or commercially exploit such information without the Council's express prior written permission. Reproduction or commercial exploitation of information provided by the Council without its express permission may be an infringement of copyright.

The council is unable to grant permission to reproduce or re-use any material that is the property of third parties.

Permission to reproduce or re-use such material must be obtained from the copyright holders.

© Blom Pictometry 2012



© Crown Copyright and database right 2017. Ordnance Survey 100023406.

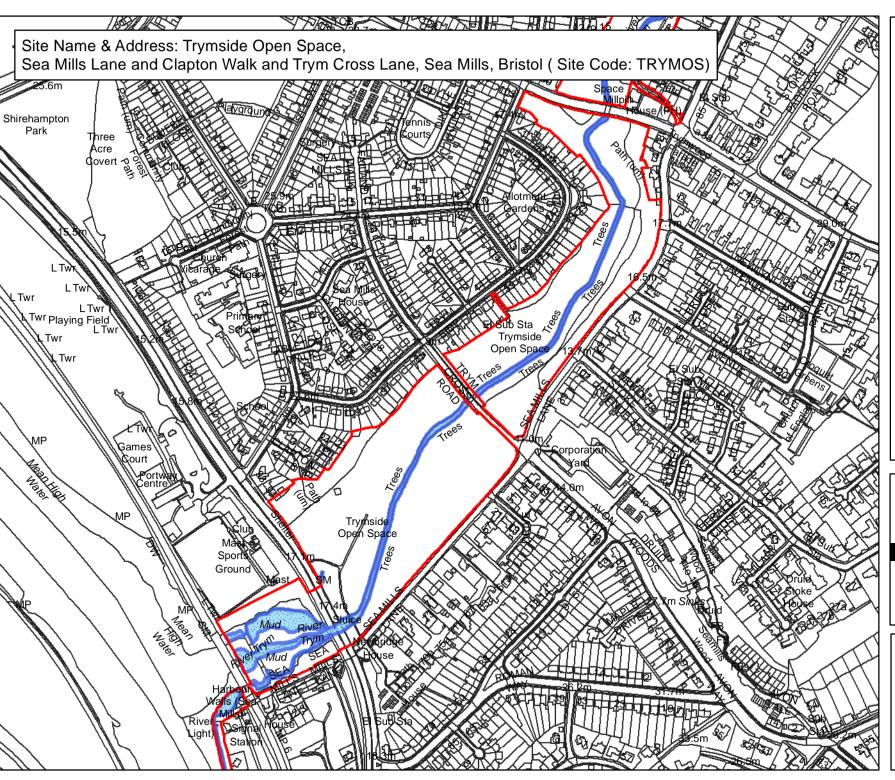
### **BRISTOL PARKS SERVICE**

Scale: @A4 1:3,730 Date: 23/01/2017



NEIGHBOURHOODS DIRECTORATE

Bristol Parks Service St AnnesHouse PO Box 3176 Phone: 0117 922 3719 Phone: bristol Giv Council bristol BS3 9FS www.bristol.gov.uk/parks



Bristol Parks Neighbourhoods

Byelaws: Fishing

Designated Areas.

#### Legend



Byelaw Sites

80000 Byelaws - Designated Fishing Areas

The provision of information by Bristol City Council does not imply a right to reproduce or commercially exploit such information without the Council's express prior written permission. Reproduction or commercial exploitation of information provided by the Council without its express permission may be an infringement of copyright.

The council is unable to grant permission to reproduce or re-use any material that is the property of third parties. Permission to reproduce or re-use such material must be obtained from the copyright holders.

Blom Pictometry 2012



© Crown Copyright and database right 2017. Ordnance Survey 100023406.

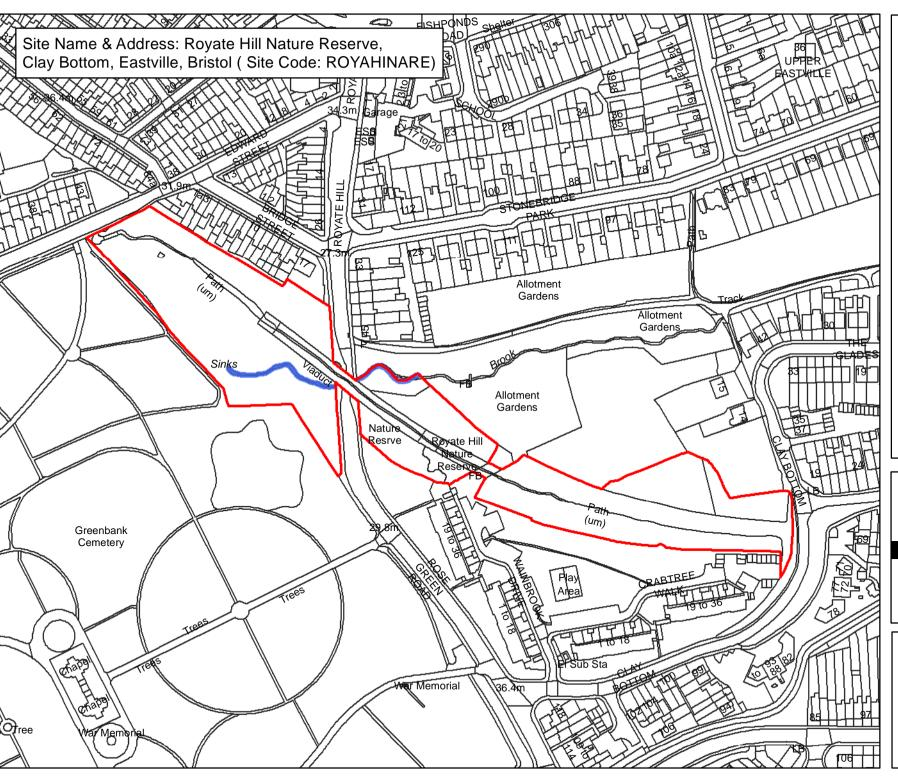
## **BRISTOL PARKS SERVICE**

Scale: @A4 1:4,890 Date: 23/01/2017



NEIGHBOURHOODS DIRECTORATE

Bristol Parks Service St AnnesHouse PO Box 3176 Phone: 0117 922 3719 Pistol City Council bristol BS3 9FS www.bristol.gov.uk/parks



Bristol Parks Neighbourhoods

**Byelaws: Fishing** 

Designated Areas.

### Legend



Byelaw Sites



Byelaws - Designated Fishing Areas

The provision of information by Bristol City Council does not imply a right to reproduce or commercially exploit such information without the Council's express prior written permission. Reproduction or commercial exploitation of information provided by the Council without its express permission may be an infringement of copyright.

The council is unable to grant permission to reproduce or re-use any material that is the property of third parties.

Permission to reproduce or re-use such material

must be obtained from the copyright holders.

© Blom Pictometry 2012



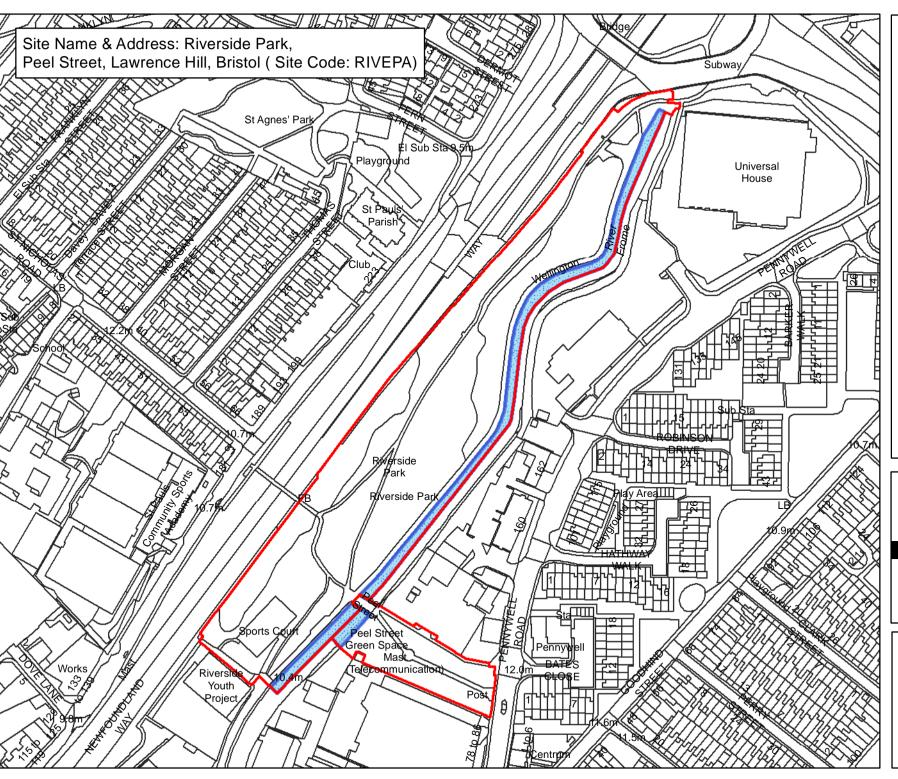
© Crown Copyright and database right 2017. Ordnance Survey 100023406.

## **BRISTOL PARKS SERVICE**

Scale: @A4 1:2,180 Date: 23/01/2017



NEIGHBOURHOODS DIRECTORATE



**Bristol Parks** Neighbourhoods

**Byelaws: Fishing** 

Designated Areas.

### Legend



Byelaw Sites



Byelaws - Designated Fishing Areas

The provision of information by Bristol City Council does not imply a right to reproduce or commercially exploit such information without the Council's express prior written permission. Reproduction or commercial exploitation of information provided by the Council without its express permission may be an infringement of

The council is unable to grant permission to reproduce or re-use any material that is the property of third parties. Permission to reproduce or re-use such material must be obtained from the copyright holders.



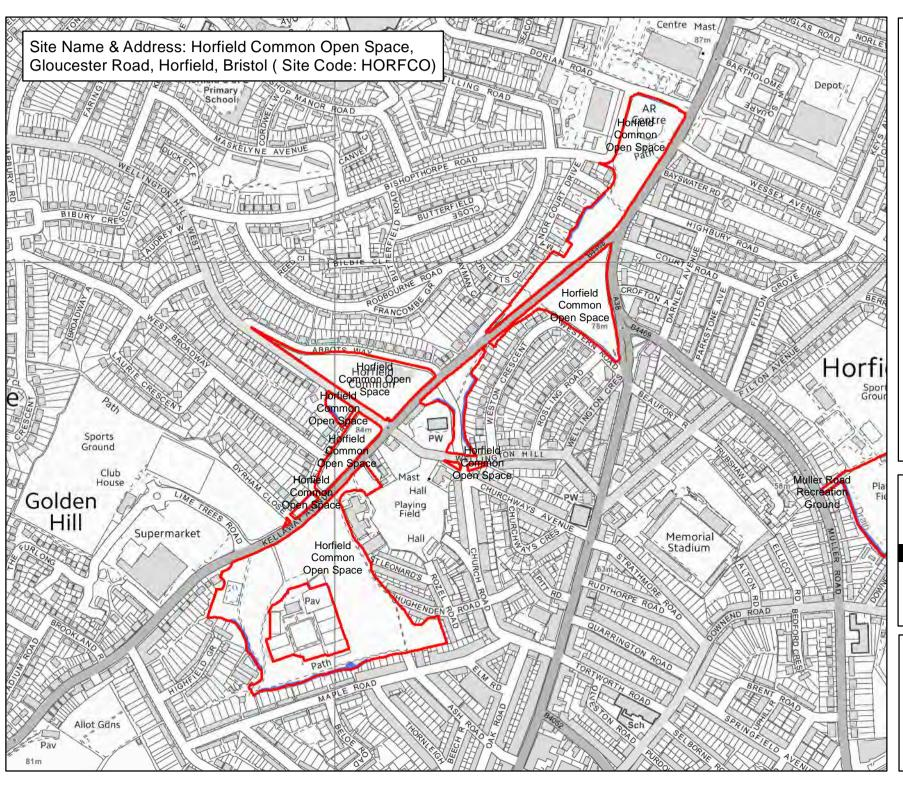
© Crown Copyright and database right 2017. Ordnance Survey 100023406.

### **BRISTOL PARKS SERVICE**

Scale: @A4 1:2,440 Date: 23/01/2017



#### **NEIGHBOURHOODS** DIRECTORATE



Bristol Parks Neighbourhoods

Byelaws: Fishing

Designated Areas.

#### Legend

Byelaw Sites

Byelaws - Designated Fishing Areas

The provision of information by Bristol City Council does not imply a right to reproduce or commercially exploit such information without the Council's express prior written permission. Reproduction or commercial exploitation of information provided by the Council without its express permission may be an infringement of copyright.

The council is unable to grant permission to reproduce or re-use any material that is the property of third parties.

Permission to reproduce or re-use such material

ermission to reproduce or re-use such mate ust be obtained from the copyright holders.

Blom Pictometry 2012



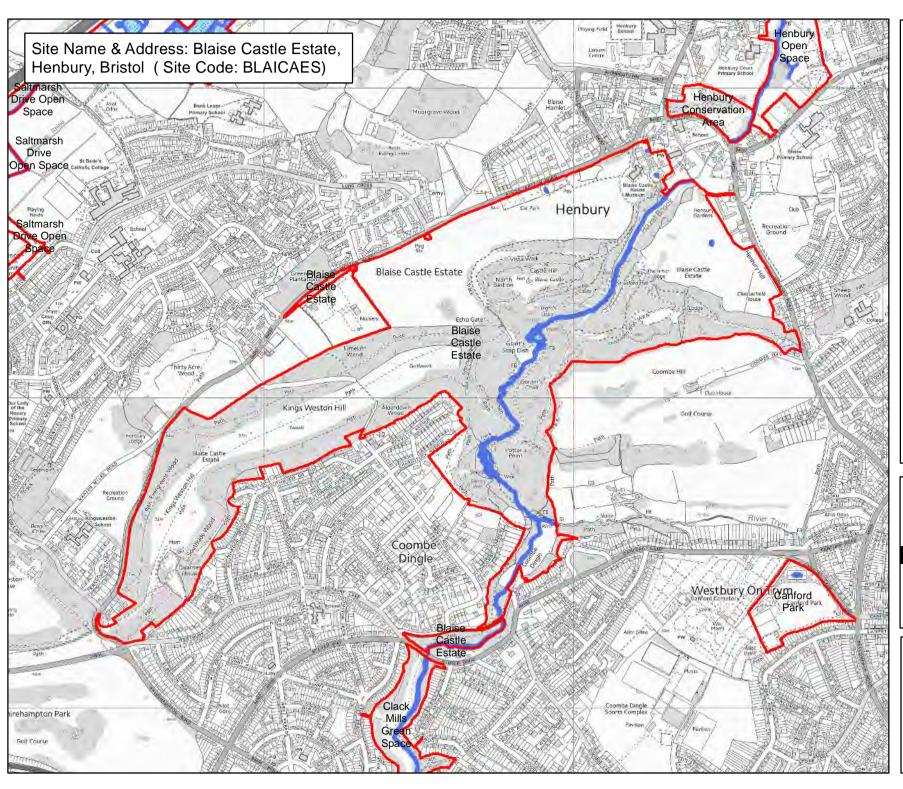
© Crown Copyright and database right 2017. Ordnance Survey 100023406.

### **BRISTOL PARKS SERVICE**

Scale: @A4 1:6,400 Date: 23/01/2017



NEIGHBOURHOODS DIRECTORATE



Bristol Parks Neighbourhoods

**Byelaws: Fishing** 

Designated Areas.

#### Legend

Byelaw Sites

Byelaws - Designated Fishing Areas

The provision of information by Bristol City Council does not imply a right to reproduce or commercially exploit such information without the Council's express prior written permission. Reproduction or commercial exploitation of information provided by the Council without its express permission may be an infringement of

The council is unable to grant permission to reproduce or re-use any material that is the property of third parties.

Permission to reproduce or re-use such material must be obtained from the copyright holders.

© Blom Pictometry 2012



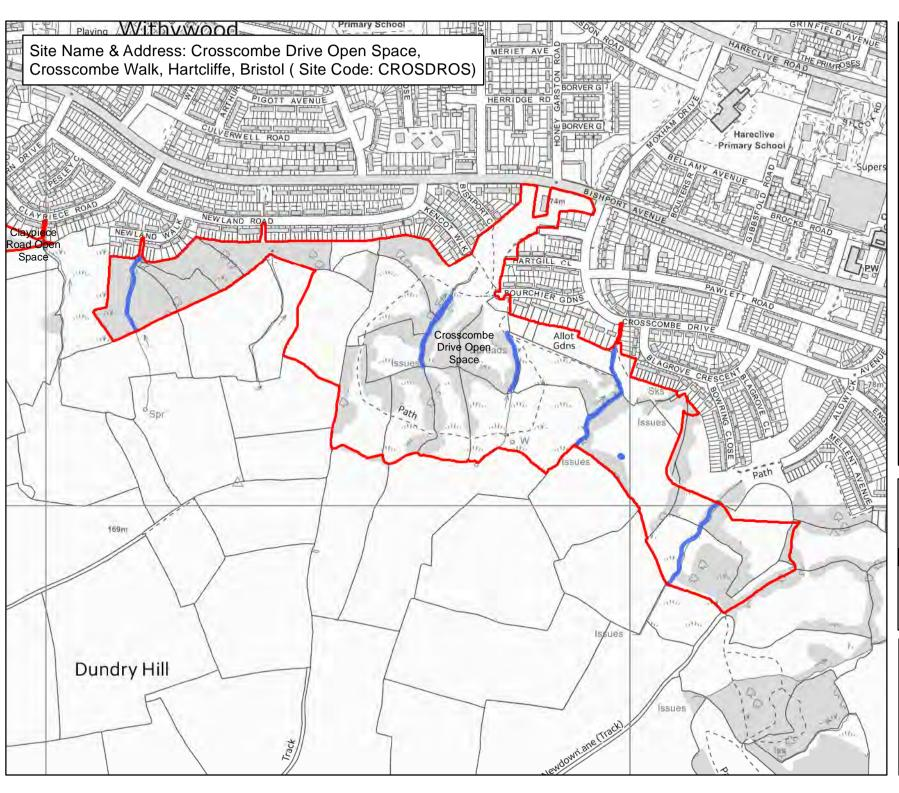
© Crown Copyright and database right 2017. Ordnance Survey 100023406.

## **BRISTOL PARKS SERVICE**

Scale: @A4 1:12,220 Date: 23/01/2017



**NEIGHBOURHOODS** 



**Bristol Parks** Neighbourhoods

Byelaws: Fishing

Designated Areas.

### Legend



Byelaw Sites



Byelaws - Designated Fishing Areas

The provision of information by Bristol City Council does not imply a right to reproduce or commercially exploit such information without the Council's express prior written permission. Reproduction or commercial exploitation of information provided by the Council without its express permission may be an infringement of

The council is unable to grant permission to reproduce or re-use any material that is the property of third parties. Permission to reproduce or re-use such material

must be obtained from the copyright holders.



© Crown Copyright and database right 2017. Ordnance Survey 100023406.

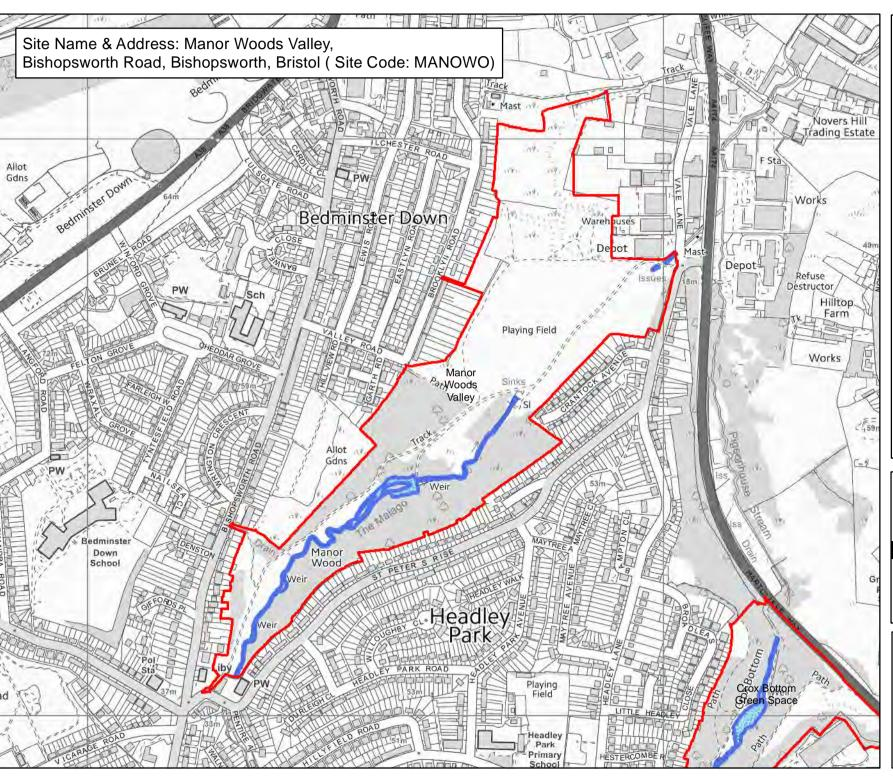
## **BRISTOL PARKS SERVICE**

Scale: @A4 1:6,480 Date: 23/01/2017



**NEIGHBOURHOODS** 

St AnnesHouse Bristol Parks Service Phone: 0117 922 3719 PO Box 3176 Bristol City Council bristolparks@bristol.gov.uk Bristol BS3 9FS www.bristol.gov.uk/parks



Bristol Parks Neighbourhoods

Byelaws: Fishing

Designated Areas.

### Legend

Вуе

Byelaw Sites

Byelaws - Designated Fishing Areas

The provision of information by Bristol City Council does not imply a right to reproduce or commercially exploit such information without the Council's express prior written permission. Reproduction or commercial exploitation of information provided by the Council without its express permission may be an infringement of copyright.

The council is unable to grant permission to reproduce or re-use any material that is the property of third parties.

Permission to reproduce or re-use such material must be obtained from the copyright holders.

Blom Pictometry 2012



© Crown Copyright and database right 2017. Ordnance Survey 100023406.

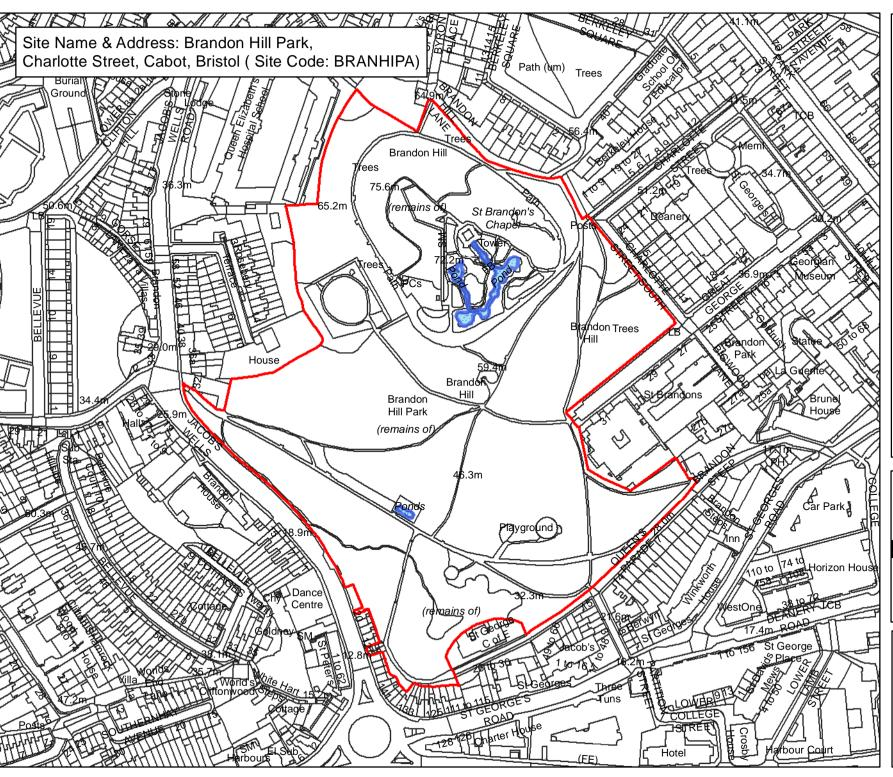
### **BRISTOL PARKS SERVICE**

Scale: @A4 1:6,570 Date: 23/01/2017



NEIGHBOURHOODS DIRECTORATE

Bristol Parks Service St AnnesHouse PO Box 3176 Phone: 0117 922 3719 Bristol City Council bristolparks@bristol.gov.uk/parks



Bristol Parks Neighbourhoods

Byelaws: Fishing

Designated Areas.

#### Legend



Byelaw Sites



Byelaws - Designated Fishing Areas

The provision of information by Bristol City Council does not imply a right to reproduce or commercially exploit such information without the Council's express prior written permission. Reproduction or commercial exploitation of information provided by the Council without its express permission may be an infringement of copyright.

The council is unable to grant permission to reproduce or re-use any material that is the property of third parties.

Permission to reproduce or re-use such material must be obtained from the copyright holders.

© Blom Pictometry 2012



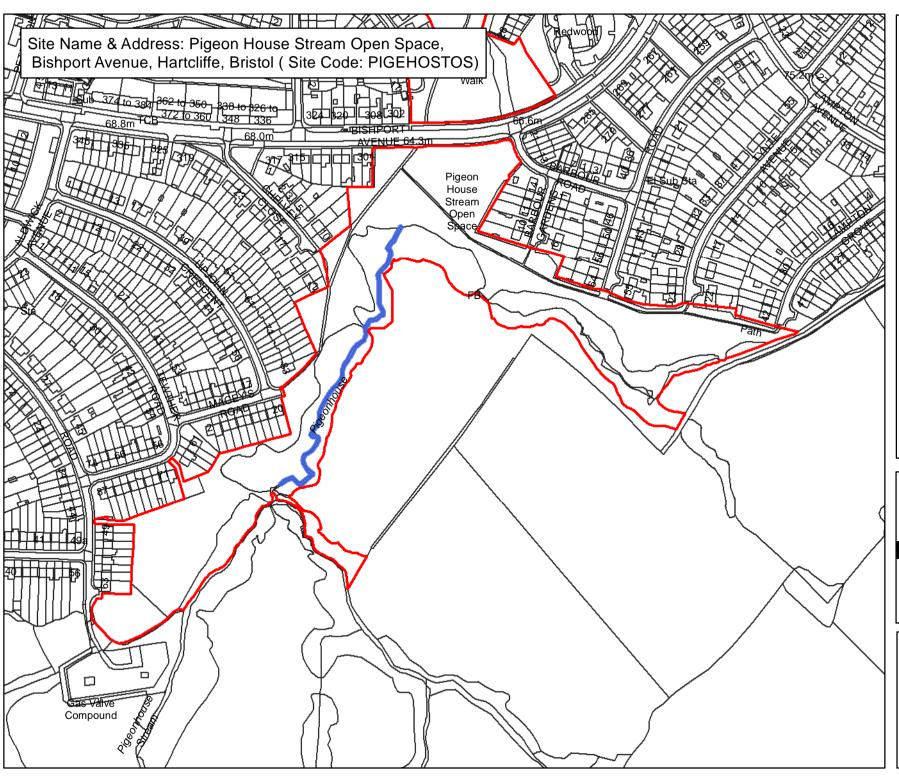
© Crown Copyright and database right 2017. Ordnance Survey 100023406.

## **BRISTOL PARKS SERVICE**

Scale: @A4 1:2,750 Date: 23/01/2017



#### NEIGHBOURHOODS DIRECTORATE



Bristol Parks Neighbourhoods

Byelaws: Fishing

Designated Areas.

### Legend



Byelaw Sites



Byelaws - Designated Fishing Areas

The provision of information by Bristol City Council does not imply a right to reproduce or commercially exploit such information without the Council's express prior written permission. Reproduction or commercial exploitation of information provided by the Council without its express permission may be an infringement of copyright.

The council is unable to grant permission to reproduce or re-use any material that is the property of third parties.

Permission to reproduce or re-use such material must be obtained from the copyright holders.

© Blom Pictometry 2012



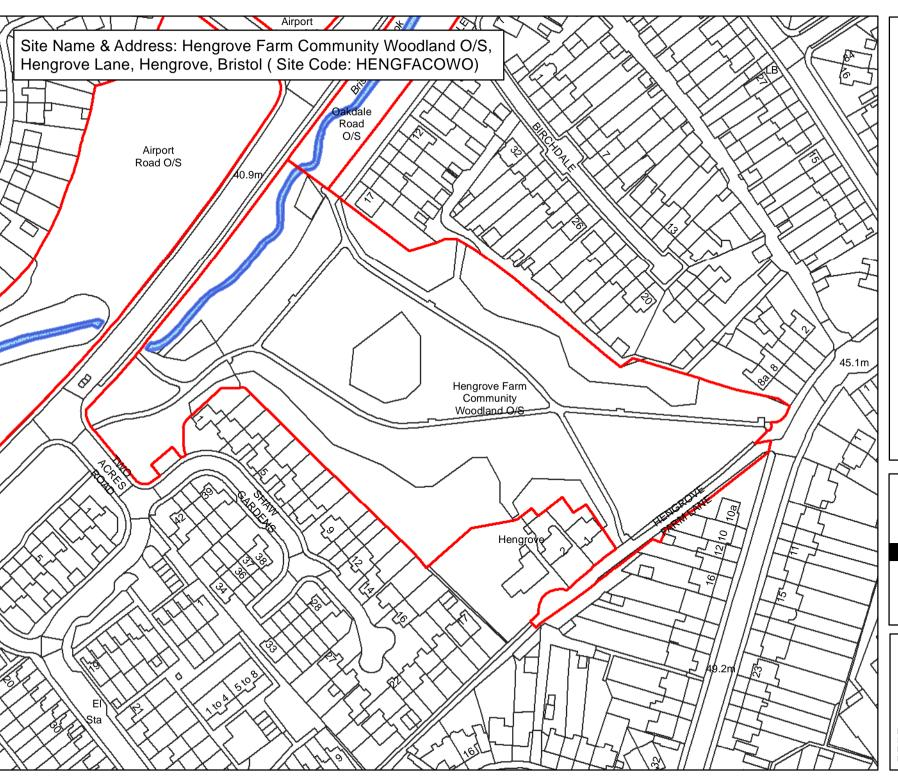
© Crown Copyright and database right 2017. Ordnance Survey 100023406.

## **BRISTOL PARKS SERVICE**

Scale: @A4 1:3,030 Date: 23/01/2017



NEIGHBOURHOODS DIRECTORATE



**Bristol Parks** Neighbourhoods

Byelaws: Fishing

Designated Areas.

### Legend



Byelaw Sites

Byelaws - Designated Fishing Areas

The provision of information by Bristol City Council does not imply a right to reproduce or commercially exploit such information without the Council's express prior written permission. Reproduction or commercial exploitation of information provided by the Council without its express permission may be an infringement of

The council is unable to grant permission to reproduce or re-use any material that is the property of third parties. Permission to reproduce or re-use such material

© Blom Pictometry 2012



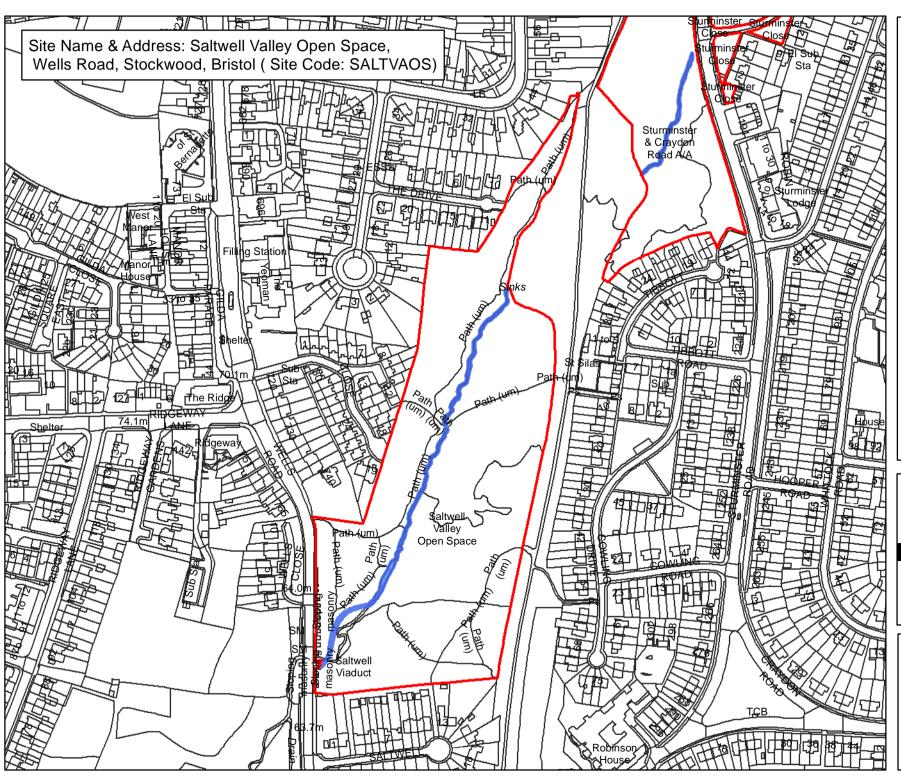
© Crown Copyright and database right 2017. Ordnance Survey 100023406.

## **BRISTOL PARKS SERVICE**

Scale: @A4 1:1,460 Date: 23/01/2017



**NEIGHBOURHOODS** DIRECTORATE



Bristol Parks Neighbourhoods

**Byelaws: Fishing** 

Designated Areas.

#### Legend



Byelaw Sites



Byelaws - Designated Fishing Areas

The provision of information by Bristol City Council does not imply a right to reproduce or commercially exploit such information without the Council's express prior written permission. Reproduction or commercial exploitation of information provided by the Council without its express permission may be an infringement of copyright.

The council is unable to grant permission to reproduce or re-use any material that is the property of third parties. Permission to reproduce or re-use such material must be obtained from the copyright holders.



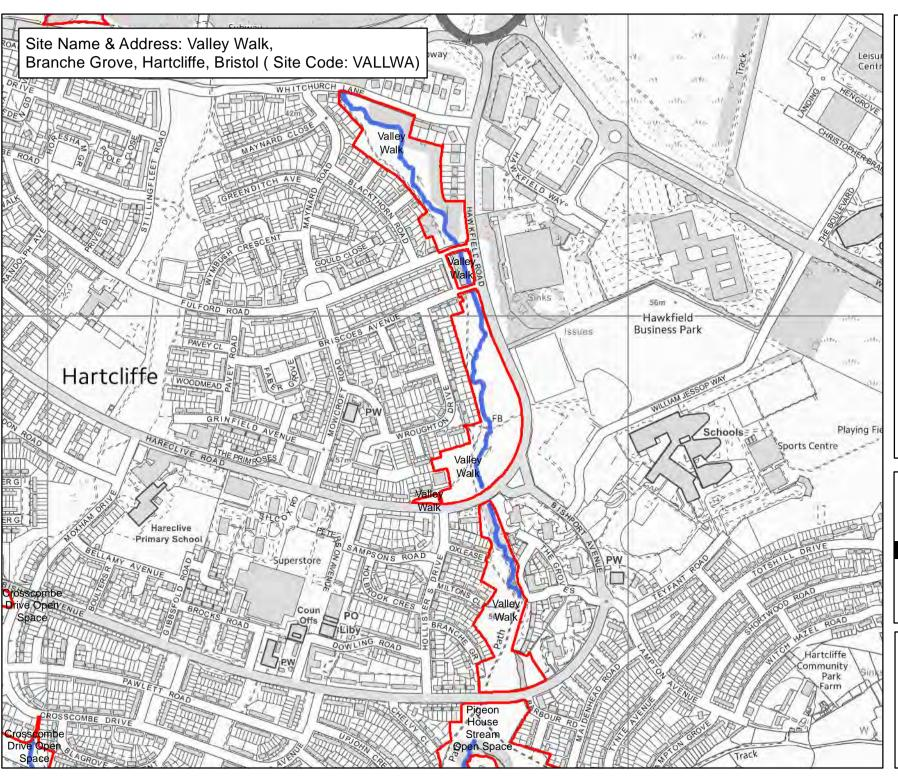
© Crown Copyright and database right 2017. Ordnance Survey 100023406.

## **BRISTOL PARKS SERVICE**

Scale: @A4 1:3,050 Date: 23/01/2017



NEIGHBOURHOODS DIRECTORATE



Bristol Parks Neighbourhoods

Byelaws: Fishing

Designated Areas.

## Legend

Byelaw Sites

Byelaws - Designated Fishing Areas

The provision of information by Bristol City Council does not imply a right to reproduce or commercially exploit such information without the Council's express prior written permission. Reproduction or commercial exploitation of information provided by the Council without its express permission may be an infringement of copyright.

The council is unable to grant permission to reproduce or re-use any material that is the property of third parties.

Permission to reproduce or re-use such materials and the produce of the such materials.

Permission to reproduce or re-use such material must be obtained from the copyright holders.

© Blom Pictometry 2012



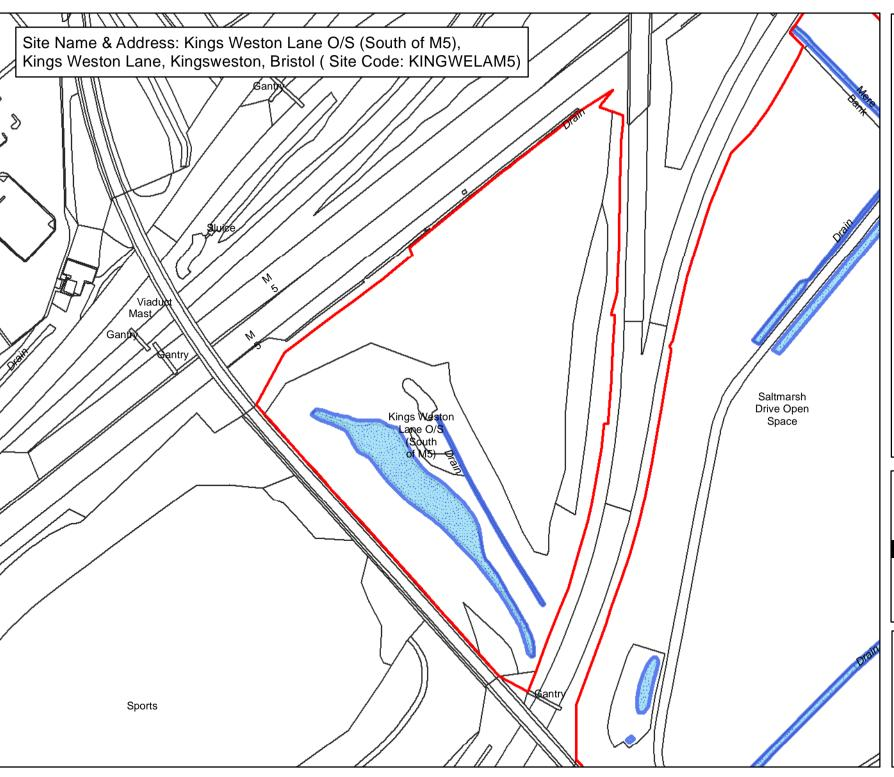
© Crown Copyright and database right 2017. Ordnance Survey 100023406.

## **BRISTOL PARKS SERVICE**

Scale: @A4 1:6,520 Date: 23/01/2017



NEIGHBOURHOODS DIRECTORATE



Bristol Parks Neighbourhoods

Byelaws: Fishing

**Designated Areas.** 

### Legend



Byelaw Sites

Byelaws - Designated Fishing Areas

The provision of information by Bristol City Council does not imply a right to reproduce or commercially exploit such information without the Council's express prior written permission. Reproduction or commercial exploitation of information provided by the Council without its express permission may be an infringement of copyright.

The council is unable to grant permission to reproduce or re-use any material that is the property of third parties.

Permission to reproduce or re-use such material must be obtained from the copyright holders.

© Blom Pictometry 2012



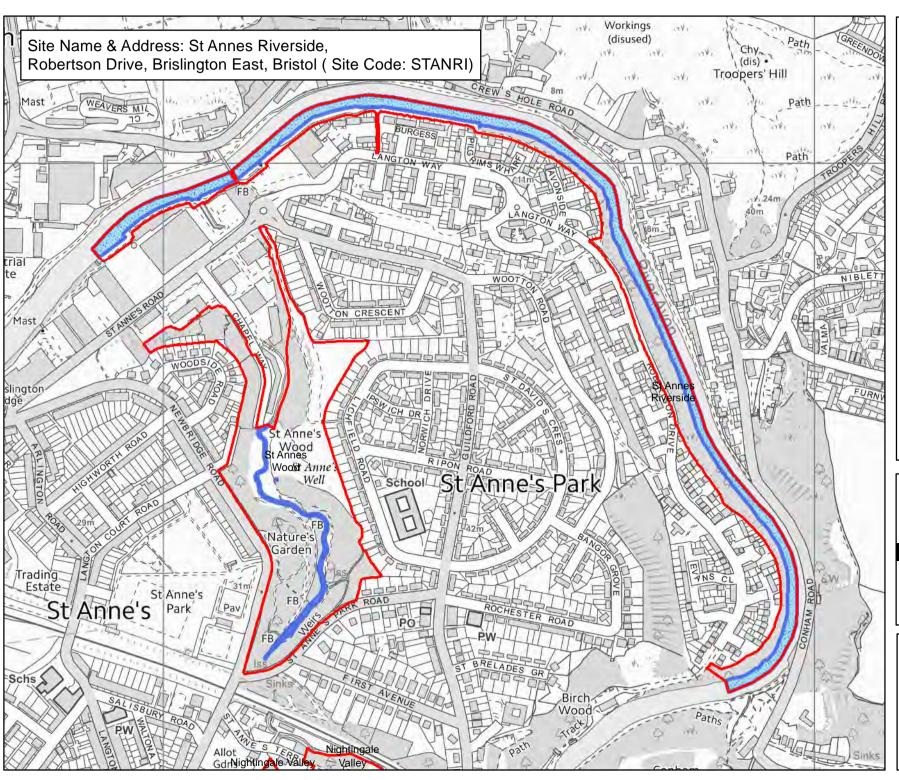
© Crown Copyright and database right 2017. Ordnance Survey 100023406.

## **BRISTOL PARKS SERVICE**

Scale: @A4 1:2,350 Date: 23/01/2017



#### NEIGHBOURHOODS DIRECTORATE



Bristol Parks Neighbourhoods

Byelaws: Fishing

Designated Areas.

### Legend



Byelaw Sites



Byelaws - Designated Fishing Areas

The provision of information by Bristol City Council does not imply a right to reproduce or commercially exploit such information without the Council's express prior written permission. Reproduction or commercial exploitation of information provided by the Council without its express permission may be an infringement of copyright.

The council is unable to grant permission to reproduce or re-use any material that is the property of third parties.

Permission to reproduce or re-use such material must be obtained from the copyright holders.

Blom Pictometry 2012



© Crown Copyright and database right 2017. Ordnance Survey 100023406.

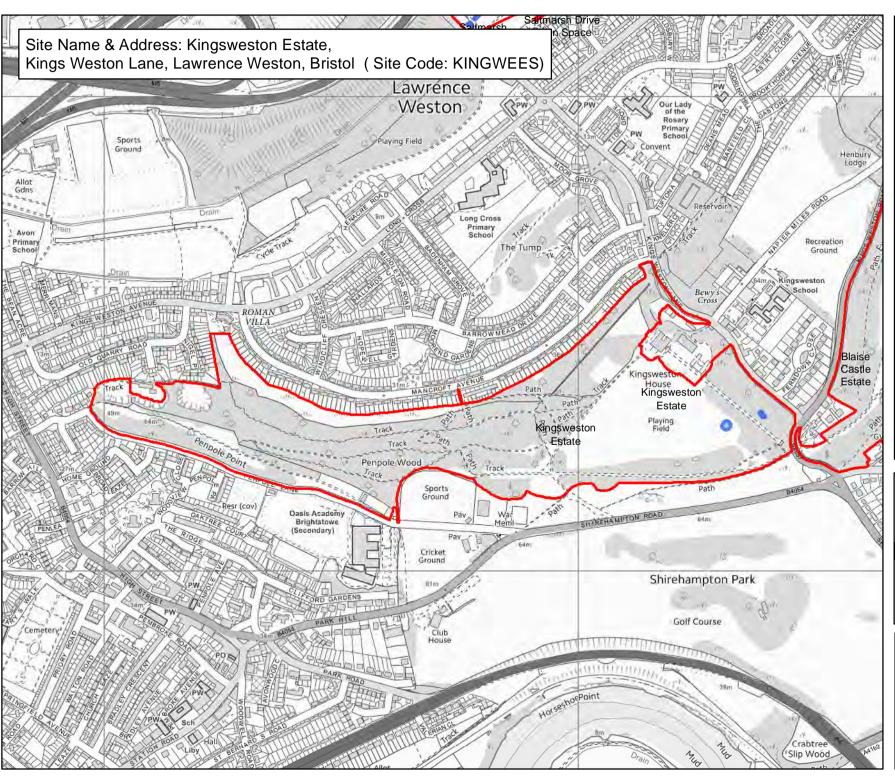
### **BRISTOL PARKS SERVICE**

Scale: @A4 1:5,810 Date: 24/01/2017



NEIGHBOURHOODS DIRECTORATE

Bristol Parks Service
PO Box 3176
Piristol City Council
Bristol BS3 9FS
St AnnesHouse
Phone: 0117 922 3719
Phone: 0117 922 3719
www.bristol.gov.uk/parks
www.bristol.gov.uk/parks



Bristol Parks Neighbourhoods

Byelaws: Fishing

Designated Areas.

## Legend

and the second

Byelaw Sites

Byelaws - Designated Fishing Areas

The provision of information by Bristol City Council does not imply a right to reproduce or commercially exploit such information without the Council's express prior written permission. Reproduction or commercial exploitation of information provided by the Council without its express permission may be an infringement of copyright.

The council is unable to grant permission to reproduce or re-use any material that is the property of third parties.

Permission to reproduce or re-use such material must be obtained from the copyright holders.

Blom Pictometry 2012



© Crown Copyright and database right 2017. Ordnance Survey 100023406.

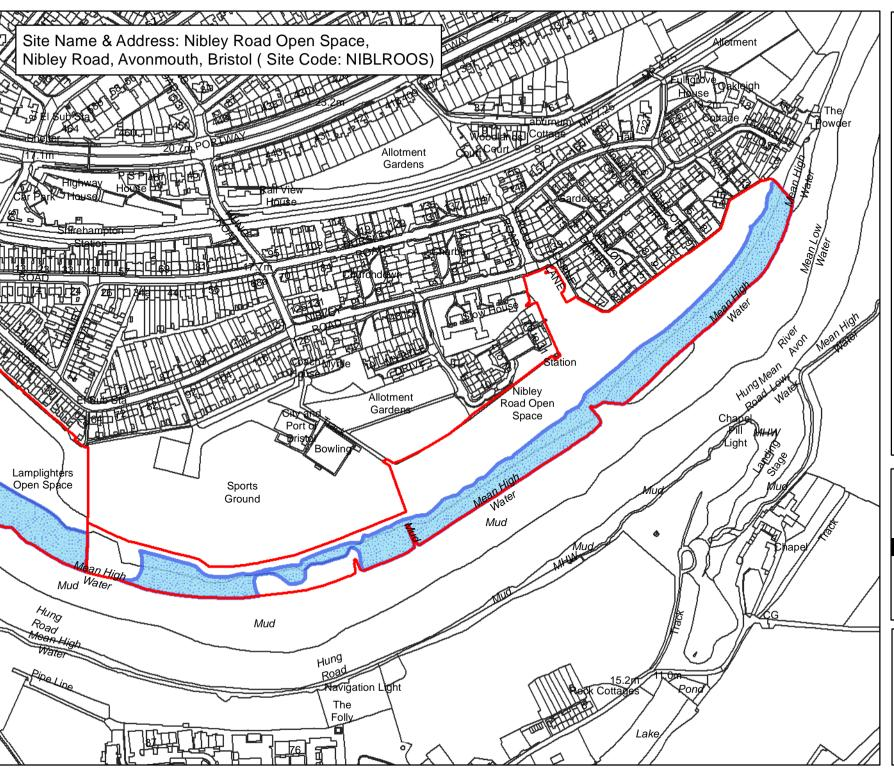
## **BRISTOL PARKS SERVICE**

Scale: @A4 1:7,980 Date: 27/02/2017



NEIGHBOURHOODS DIRECTORATE

Bristol Parks Service
PO Box 3176
Piristol City Council
Bristol BS3 9FS
St AnnesHouse
Phone: 0117 922 3719
Phone: 0117 922 3719
www.bristol.gov.uk/parks
www.bristol.gov.uk/parks



Bristol Parks Neighbourhoods

Byelaws: Fishing

Designated Areas.

#### Legend



Byelaw Sites

Byelaws - Designated Fishing Areas

The provision of information by Bristol City Council does not imply a right to reproduce or commercially exploit such information without the Council's express prior written permission. Reproduction or commercial exploitation of information provided by the Council without its express permission may be an infringement of copyright.

The council is unable to grant permission to reproduce or re-use any material that is the property of third parties. Permission to reproduce or re-use such material must be obtained from the copyright holders.

© Blom Pictometry 2012



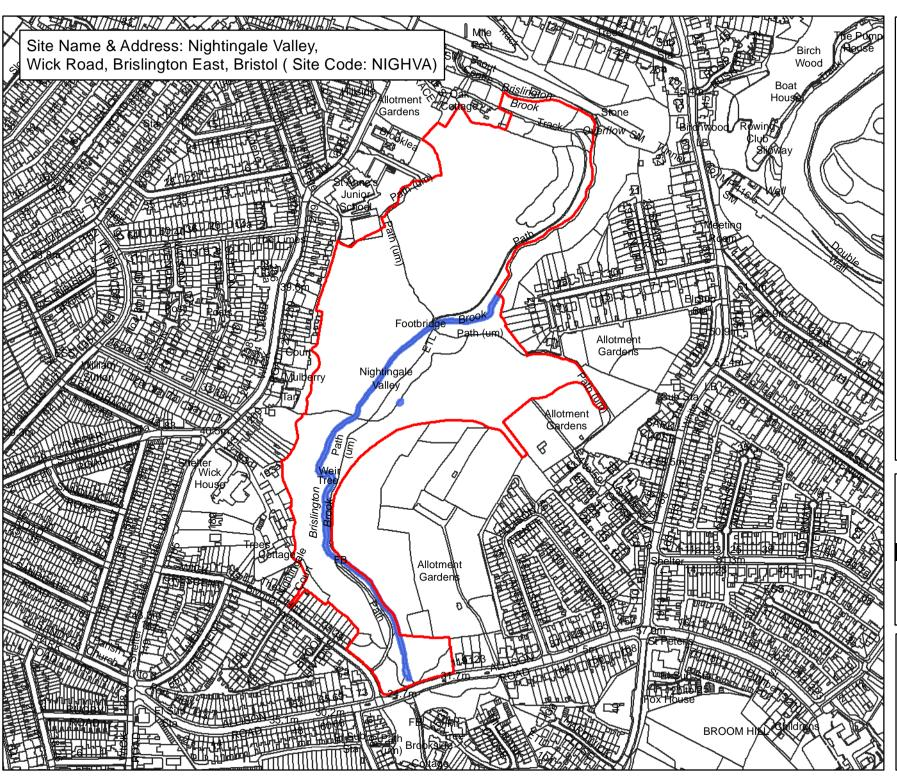
© Crown Copyright and database right 2017. Ordnance Survey 100023406.

### **BRISTOL PARKS SERVICE**

Scale: @A4 1:4,190 Date: 23/01/2017



NEIGHBOURHOODS DIRECTORATE



Bristol Parks Neighbourhoods

Byelaws: Fishing

Designated Areas.

### Legend



Byelaw Sites



Byelaws - Designated Fishing Areas

The provision of information by Bristol City Council does not imply a right to reproduce or commercially exploit such information without the Council's express prior written permission. Reproduction or commercial exploitation of information provided by the Council without its express permission may be an infringement of copyright.

The council is unable to grant permission to reproduce or re-use any material that is the property of third parties.

Permission to reproduce or re-use such material must be obtained from the copyright holders.

© Blom Pictometry 2012



© Crown Copyright and database right 2017. Ordnance Survey 100023406.

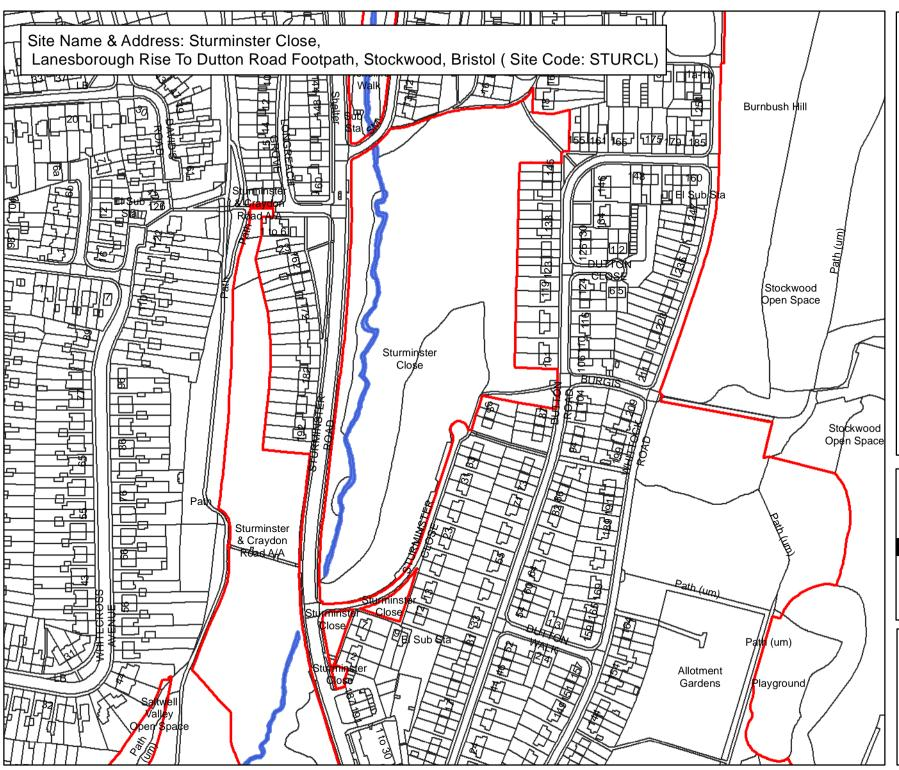
### **BRISTOL PARKS SERVICE**

Scale: @A4 1:4,920 Date: 23/01/2017



NEIGHBOURHOODS DIRECTORATE

Bristol Parks Service St AnnesHouse PO Box 3176 Phone: 0117 922 3719 Pristol City Council Bristol BS3 9FS www.bristol.gov.uk/parks



**Bristol Parks** Neighbourhoods

Byelaws: Fishing

Designated Areas.

#### Legend



Byelaw Sites



Byelaws - Designated Fishing Areas

The provision of information by Bristol City Council does not imply a right to reproduce or commercially exploit such information without the Council's express prior written permission. Reproduction or commercial exploitation of information provided by the Council without its express permission may be an infringement of

The council is unable to grant permission to reproduce or re-use any material that is the property of third parties. Permission to reproduce or re-use such material must be obtained from the copyright holders.

© Blom Pictometry 2012



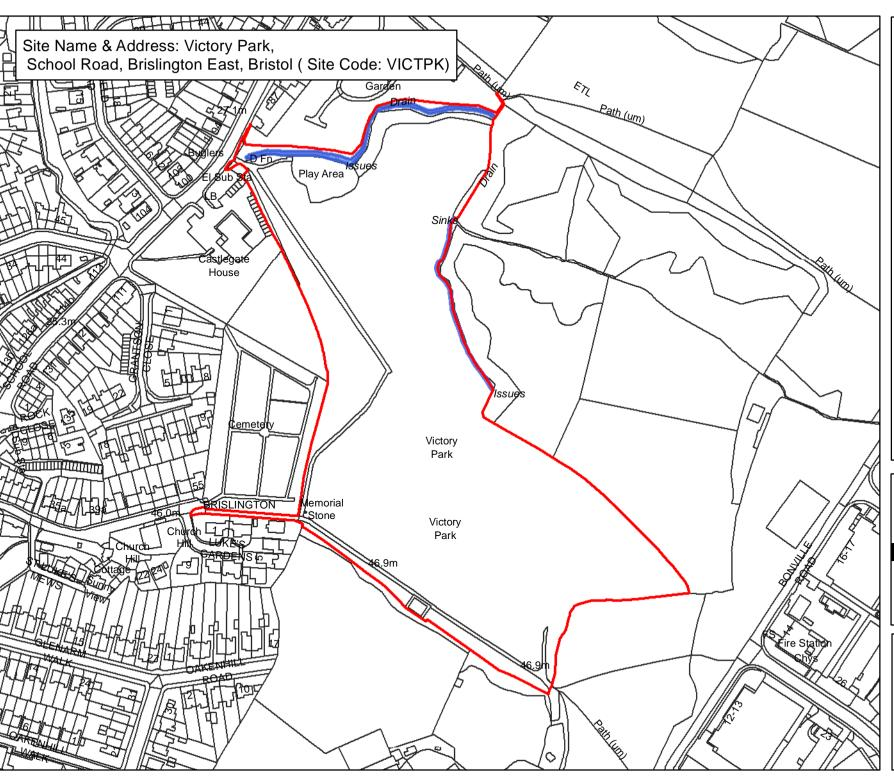
© Crown Copyright and database right 2017. Ordnance Survey 100023406.

### **BRISTOL PARKS SERVICE**

Scale: @A4 1:2.720 Date: 23/01/2017



**NEIGHBOURHOODS** DIRECTORATE



Bristol Parks Neighbourhoods

Byelaws: Fishing

Designated Areas.

### Legend



Byelaw Sites



Byelaws - Designated Fishing Areas

The provision of information by Bristol City Council does not imply a right to reproduce or commercially exploit such information without the Council's express prior written permission. Reproduction or commercial exploitation of information provided by the Council without its express permission may be an infringement of copyright.

The council is unable to grant permission to reproduce or re-use any material that is the property of third parties.

Permission to reproduce or re-use such material must be obtained from the copyright holders.

© Blom Pictometry 2012



© Crown Copyright and database right 2017. Ordnance Survey 100023406.

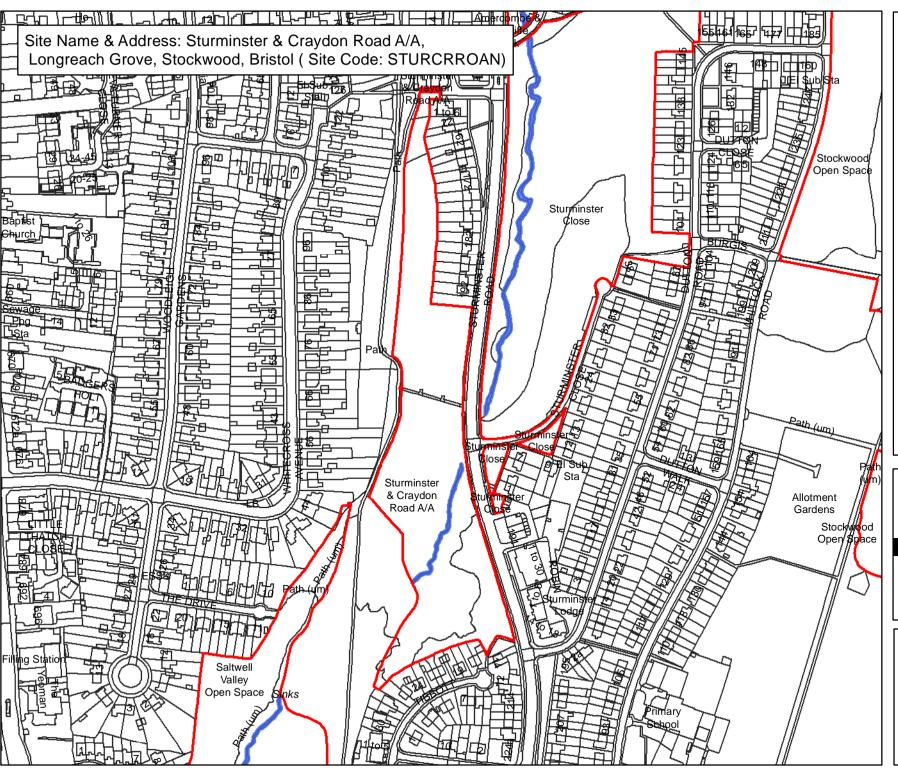
## **BRISTOL PARKS SERVICE**

Scale: @A4 1:2,590 Date: 23/01/2017



NEIGHBOURHOODS DIRECTORATE

Bristol Parks Service St AnnesHouse
PO Box 3176 Phone: 0117 922 3719
Bristol City Council bristol.gav.uk/parks
www.bristol.gov.uk/parks



Bristol Parks Neighbourhoods

Byelaws: Fishing

**Designated Areas.** 

#### Legend



Byelaw Sites



Byelaws - Designated Fishing Areas

The provision of information by Bristol City Council does not imply a right to reproduce or commercially exploit such information without the Council's express prior written permission. Reproduction or commercial exploitation of information provided by the Council without its express permission may be an infringement of copyright.

The council is unable to grant permission to reproduce or re-use any material that is the property of third parties.

Permission to reproduce or re-use such material



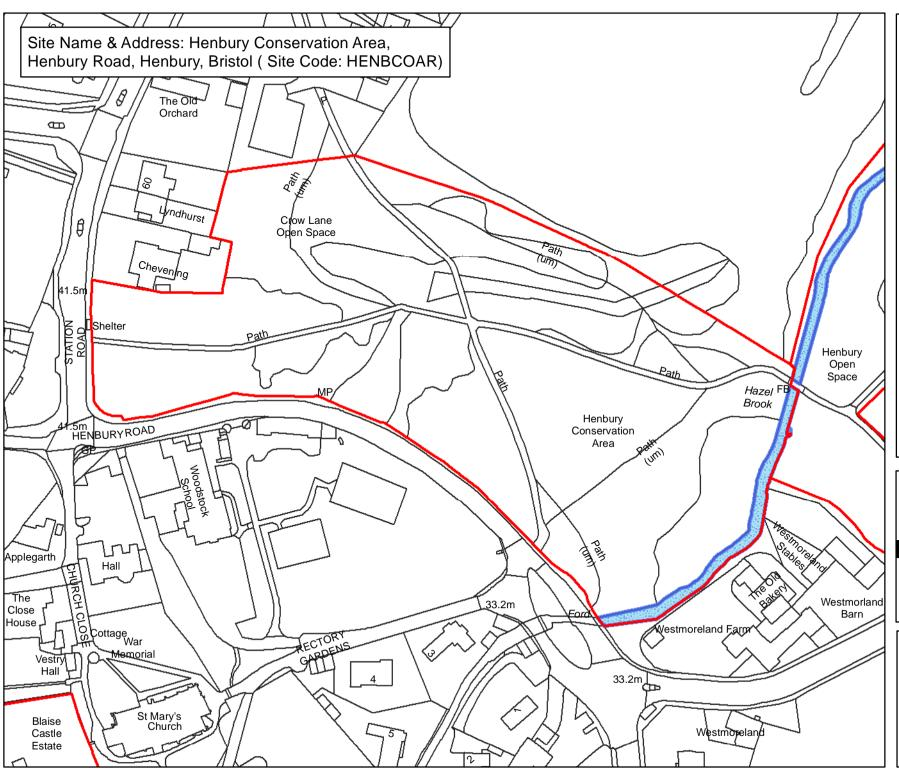
© Crown Copyright and database right 2017. Ordnance Survey 100023406.

## **BRISTOL PARKS SERVICE**

Scale: @A4 1:3,100 Date: 23/01/2017



NEIGHBOURHOODS DIRECTORATE



Bristol Parks Neighbourhoods

Byelaws: Fishing

Designated Areas.

### Legend



Byelaw Sites

Byelaws - Designated Fishing Areas

The provision of information by Bristol City Council does not imply a right to reproduce or commercially exploit such information without the Council's express prior written permission. Reproduction or commercial exploitation of information provided by the Council without its express permission may be an infringement of copyright.

The council is unable to grant permission to reproduce or re-use any material that is the property of third parties.

Permission to reproduce or re-use such material

© Blom Pictometry 2012



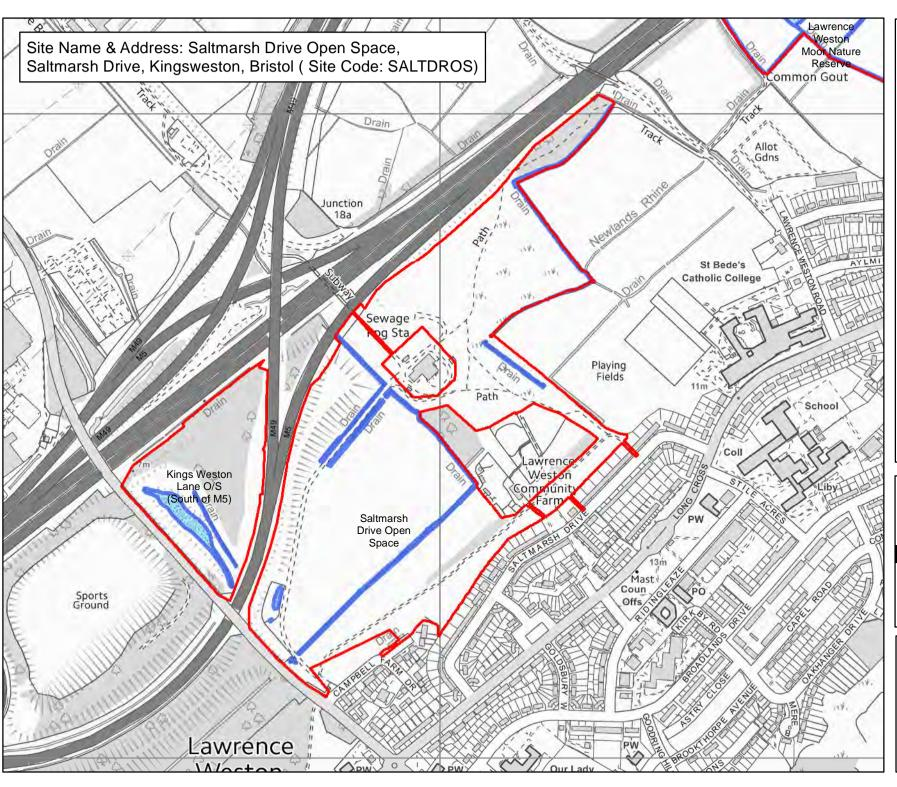
© Crown Copyright and database right 2017. Ordnance Survey 100023406.

## **BRISTOL PARKS SERVICE**

Scale: @A4 1:1,500 Date: 23/01/2017



NEIGHBOURHOODS DIRECTORATE



**Bristol Parks** Neighbourhoods

**Byelaws: Fishing** 

Designated Areas.

## Legend

Byelaw Sites

Byelaws - Designated Fishing Areas

The provision of information by Bristol City Council does not imply a right to reproduce or commercially exploit such information without the Council's express prior written permission. Reproduction or commercial exploitation of information provided by the Council without its express permission may be an infringement of

The council is unable to grant permission to reproduce or re-use any material that is the property of third parties. Permission to reproduce or re-use such material



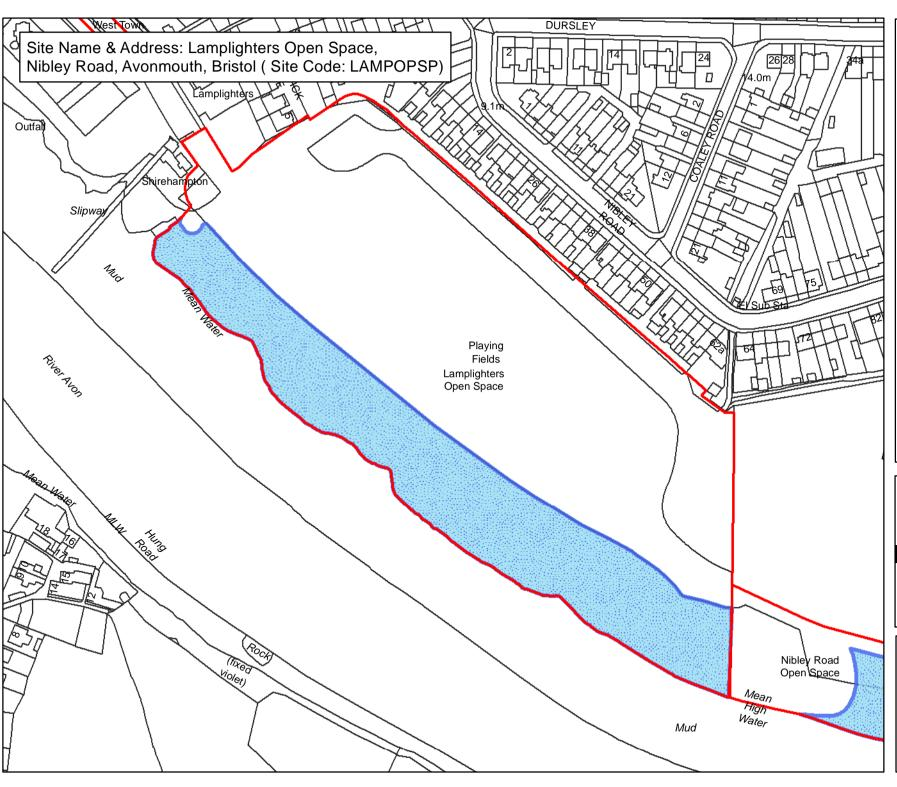
© Crown Copyright and database right 2017. Ordnance Survey 100023406.

### **BRISTOL PARKS SERVICE**

Scale: @A4 1:5,880 Date: 23/01/2017



**NEIGHBOURHOODS** 



**Bristol Parks** Neighbourhoods

Byelaws: Fishing

Designated Areas.

### Legend



Byelaw Sites



Byelaws - Designated Fishing Areas

The provision of information by Bristol City Council does not imply a right to reproduce or commercially exploit such information without the Council's express prior written permission. Reproduction or commercial exploitation of information provided by the Council without its express permission may be an infringement of

The council is unable to grant permission to reproduce or re-use any material that is the property of third parties. Permission to reproduce or re-use such material must be obtained from the copyright holders.

© Blom Pictometry 2012



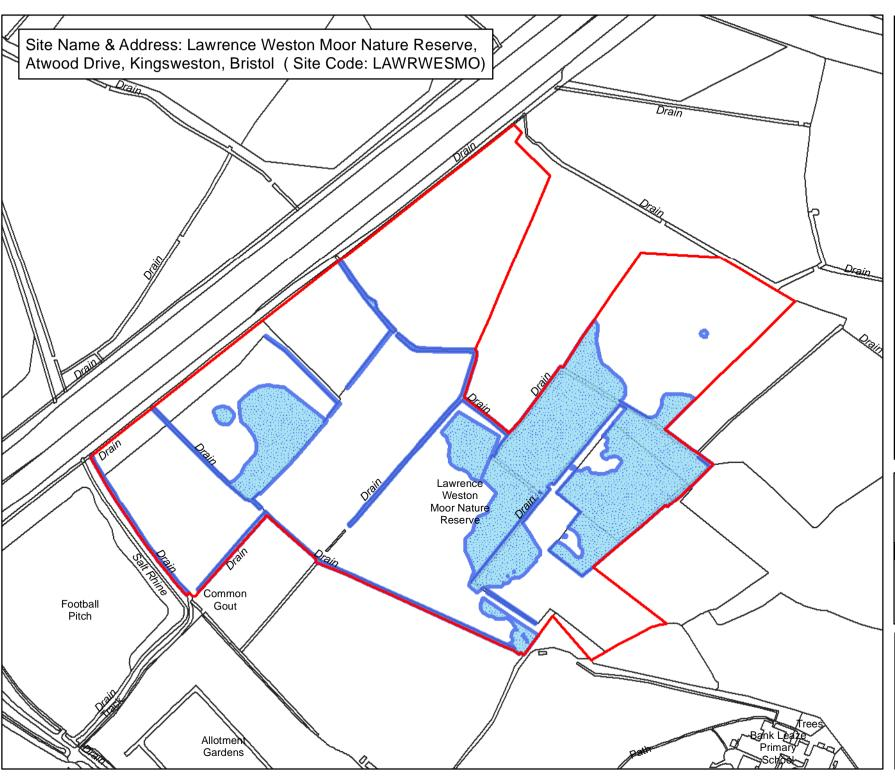
© Crown Copyright and database right 2017. Ordnance Survey 100023406.

## **BRISTOL PARKS SERVICE**

Scale: @A4 1:1,840 Date: 23/01/2017



**NEIGHBOURHOODS** DIRECTORATE



Bristol Parks Neighbourhoods

**Byelaws: Fishing** 

Designated Areas.

## Legend



Byelaw Sites

Byelaws - Designated Fishing Areas

The provision of information by Bristol City Council does not imply a right to reproduce or commercially exploit such information without the Council's express prior written permission. Reproduction or commercial exploitation of information provided by the Council without its express permission may be an infringement of copyright.

The council is unable to grant permission to reproduce or re-use any material that is the property of third parties.

Permission to reproduce or re-use such material

must be obtained from the copyright holders.

© Blom Pictometry 2012



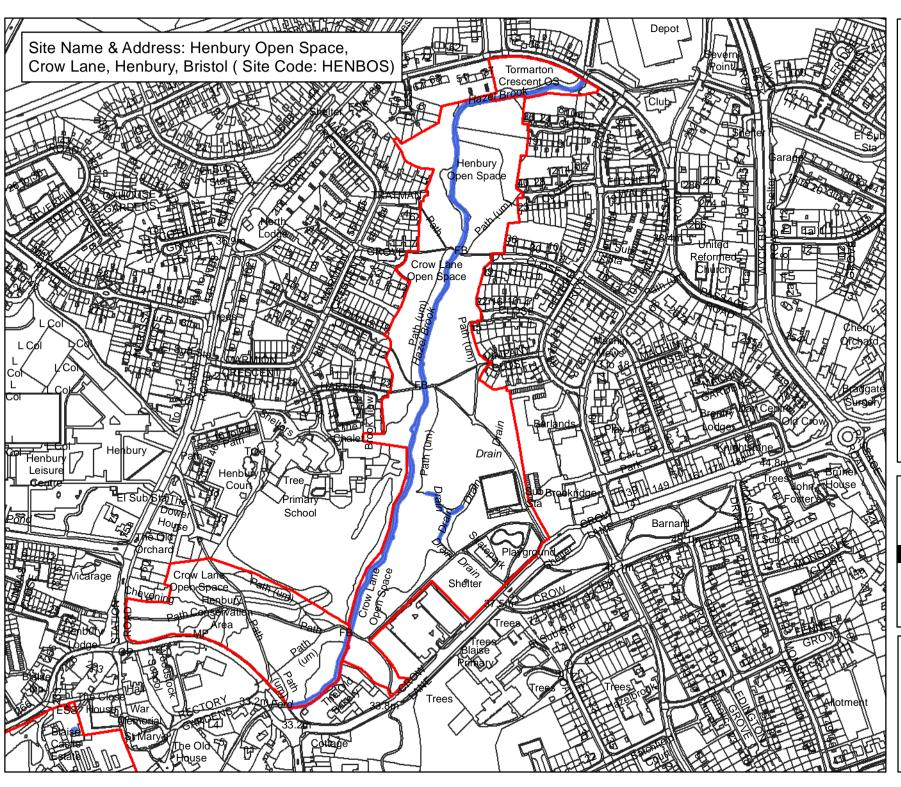
© Crown Copyright and database right 2017. Ordnance Survey 100023406.

## **BRISTOL PARKS SERVICE**

Scale: @A4 1:2,970 Date: 23/01/2017



NEIGHBOURHOODS DIRECTORATE



Bristol Parks Neighbourhoods

Byelaws: Fishing

Designated Areas.

## Legend



Byelaw Sites



Byelaws - Designated Fishing Areas

The provision of information by Bristol City Council does not imply a right to reproduce or commercially exploit such information without the Council's express prior written permission. Reproduction or commercial exploitation of information provided by the Council without its express permission may be an infringement of copyright.

The council is unable to grant permission to reproduce or re-use any material that is the property of third parties.

Permission to reproduce or re-use such material must be obtained from the copyright holders.

© Blom Pictometry 2012



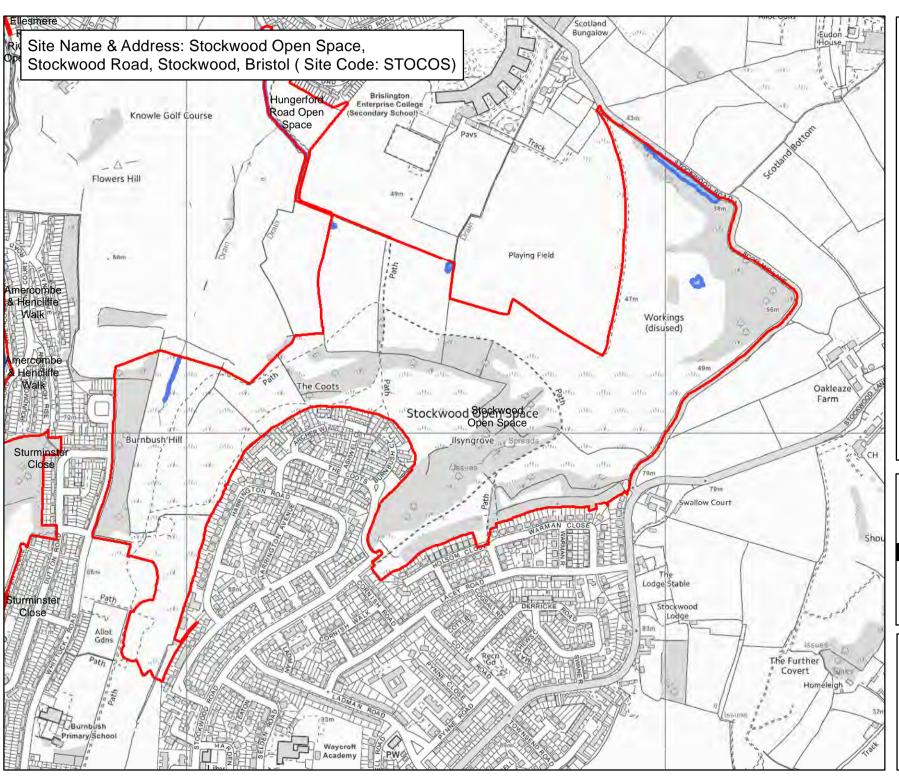
© Crown Copyright and database right 2017.
Ordnance Survey 100023406.

## **BRISTOL PARKS SERVICE**

Scale: @A4 1:4,730 Date: 23/01/2017



NEIGHBOURHOODS DIRECTORATE



Bristol Parks Neighbourhoods

Byelaws: Fishing

Designated Areas.

#### Legend

B

Byelaw Sites

Byelaws - Designated Fishing Areas

The provision of information by Bristol City Council does not imply a right to reproduce or commercially exploit such information without the Council's express prior written permission. Reproduction or commercial exploitation of information provided by the Council without its express permission may be an infringement of copyright.

The council is unable to grant permission to reproduce or re-use any material that is the property of third parties.

Permission to reproduce or re-use such material must be obtained from the copyright holders.

© Blom Pictometry 2012



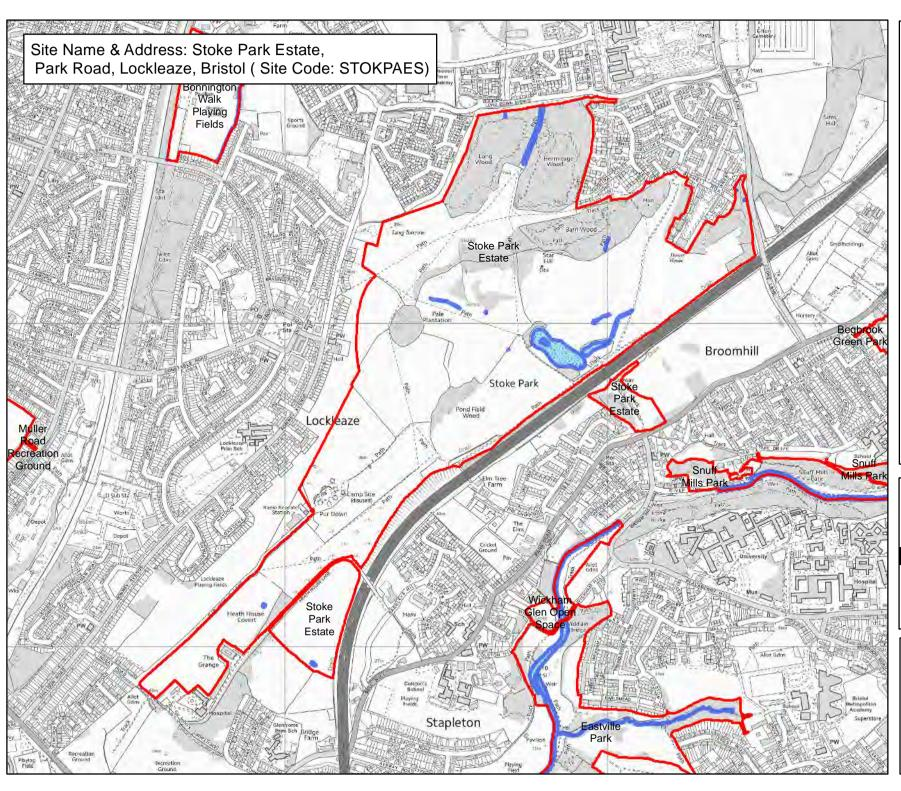
© Crown Copyright and database right 2017. Ordnance Survey 100023406.

## **BRISTOL PARKS SERVICE**

Scale: @A4 1:7,900 Date: 23/01/2017



NEIGHBOURHOODS DIRECTORATE



**Bristol Parks** Neighbourhoods

Byelaws: Fishing

Designated Areas.

### Legend

Byelaw Sites

Byelaws - Designated Fishing Areas

The provision of information by Bristol City Council does not imply a right to reproduce or commercially exploit such information without the Council's express prior written permission. Reproduction or commercial exploitation of information provided by the Council without its express permission may be an infringement of

The council is unable to grant permission to reproduce or re-use any material that is the property of third parties.

Permission to reproduce or re-use such material must be obtained from the copyright holders.



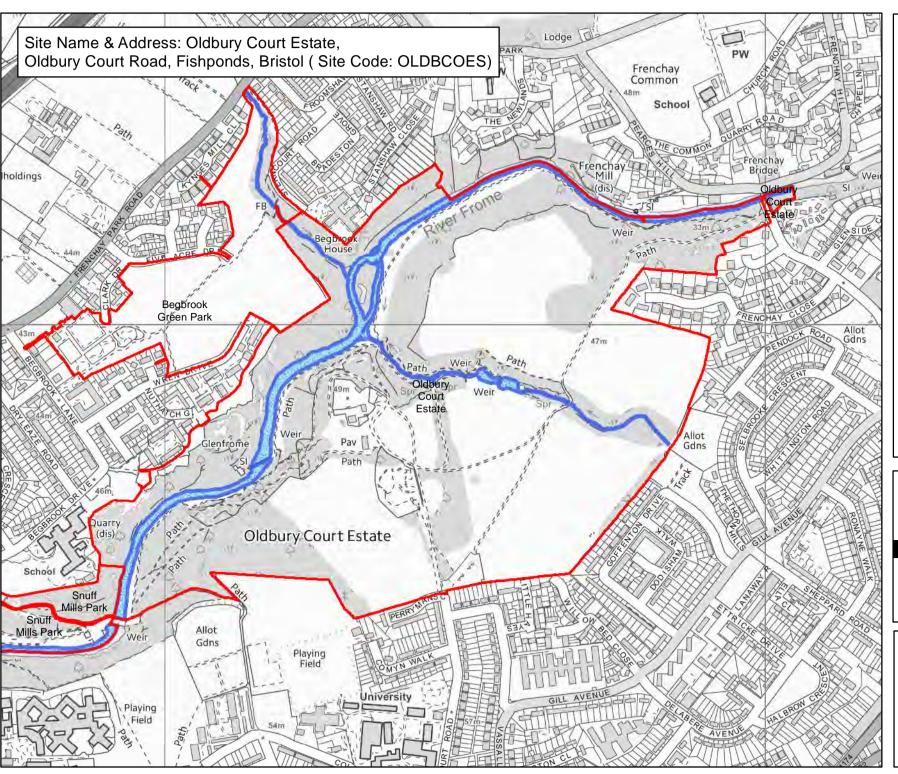
© Crown Copyright and database right 2017.
Ordnance Survey 100023406.

## **BRISTOL PARKS SERVICE**

Scale: @A4 1:11,740 Date: 23/01/2017



**NEIGHBOURHOODS** 



**Bristol Parks** Neighbourhoods

Byelaws: Fishing

Designated Areas.

### Legend



Byelaw Sites

Byelaws - Designated Fishing Areas

The provision of information by Bristol City Council does not imply a right to reproduce or commercially exploit such information without the Council's express prior written permission. Reproduction or commercial exploitation of information provided by the Council without its express permission may be an infringement of

The council is unable to grant permission to reproduce or re-use any material that is the property of third parties.

Permission to reproduce or re-use such material



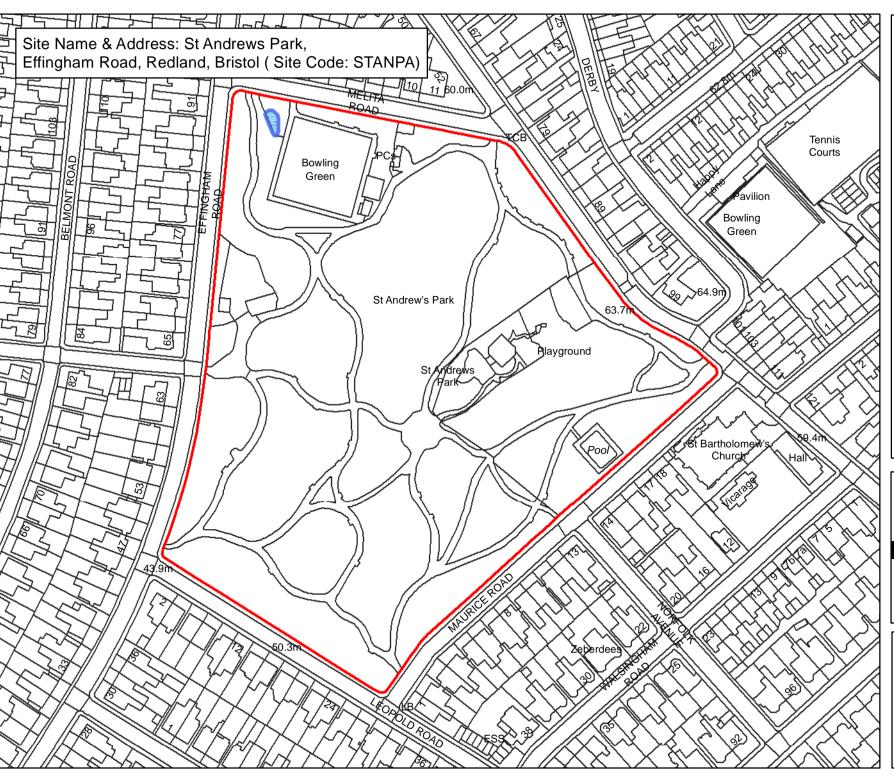
© Crown Copyright and database right 2017. Ordnance Survey 100023406.

## **BRISTOL PARKS SERVICE**

Scale: @A4 1:6,300 Date: 23/01/2017



**NEIGHBOURHOODS** 



**Bristol Parks** Neighbourhoods

Byelaws: Fishing

Designated Areas.

### Legend



Byelaw Sites



Byelaws - Designated Fishing Areas

The provision of information by Bristol City Council does not imply a right to reproduce or commercially exploit such information without the Council's express prior written permission. Reproduction or commercial exploitation of information provided by the Council without its express permission may be an infringement of

The council is unable to grant permission to reproduce or re-use any material that is the property of third parties. Permission to reproduce or re-use such material must be obtained from the copyright holders.

© Blom Pictometry 2012



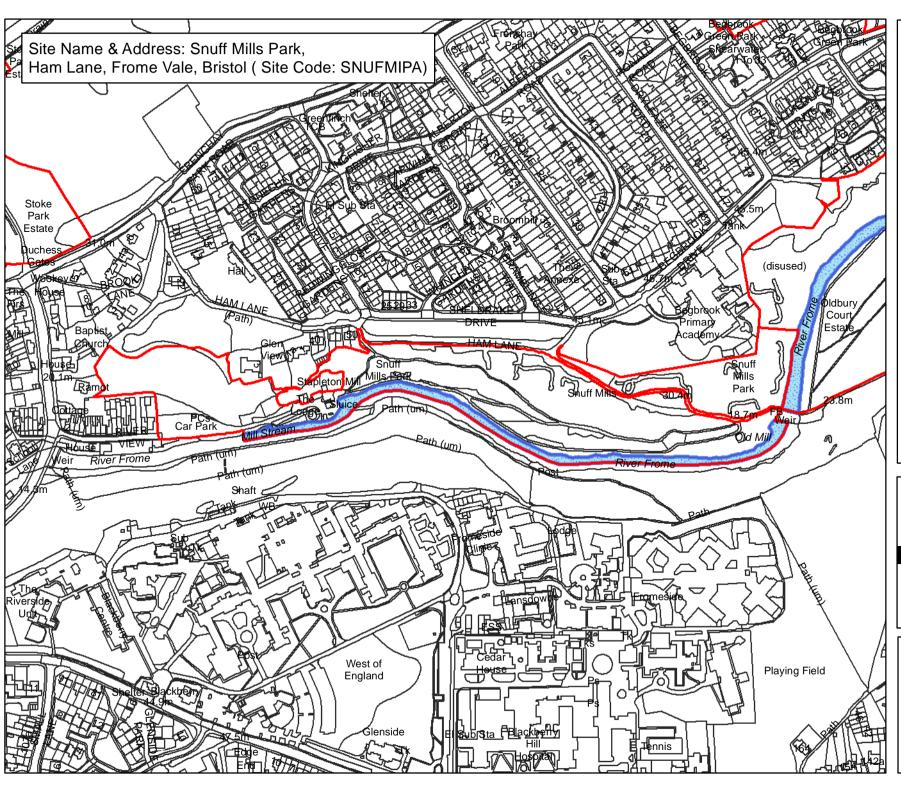
© Crown Copyright and database right 2017. Ordnance Survey 100023406.

## **BRISTOL PARKS SERVICE**

Scale: @A4 1:1,790 Date: 23/01/2017



**NEIGHBOURHOODS** DIRECTORATE



**Bristol Parks** Neighbourhoods

**Byelaws: Fishing** 

Designated Areas.

### Legend



Byelaw Sites



Byelaws - Designated Fishing Areas

The provision of information by Bristol City Council does not imply a right to reproduce or commercially exploit such information without the Council's express prior written permission. Reproduction or commercial exploitation of information provided by the Council without its express permission may be an infringement of

The council is unable to grant permission to reproduce or re-use any material that is the property of third parties. Permission to reproduce or re-use such material must be obtained from the copyright holders.



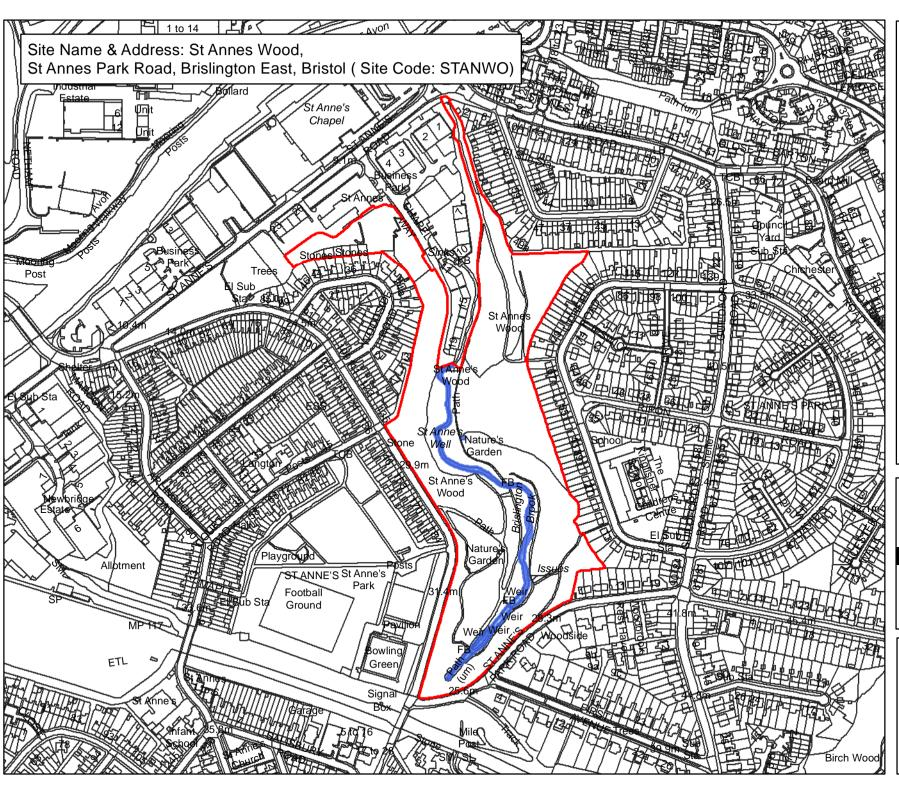
© Crown Copyright and database right 2017. Ordnance Survey 100023406.

### **BRISTOL PARKS SERVICE**

Scale: @A4 1:4.020 Date: 23/01/2017



**NEIGHBOURHOODS** 



**Bristol Parks** Neighbourhoods

Byelaws: Fishing

Designated Areas.

#### Legend



Byelaw Sites



Byelaws - Designated Fishing Areas

The provision of information by Bristol City Council does not imply a right to reproduce or commercially exploit such information without the Council's express prior written permission. Reproduction or commercial exploitation of information provided by the Council without its express permission may be an infringement of

The council is unable to grant permission to reproduce or re-use any material that is the property of third parties. Permission to reproduce or re-use such material must be obtained from the copyright holders.



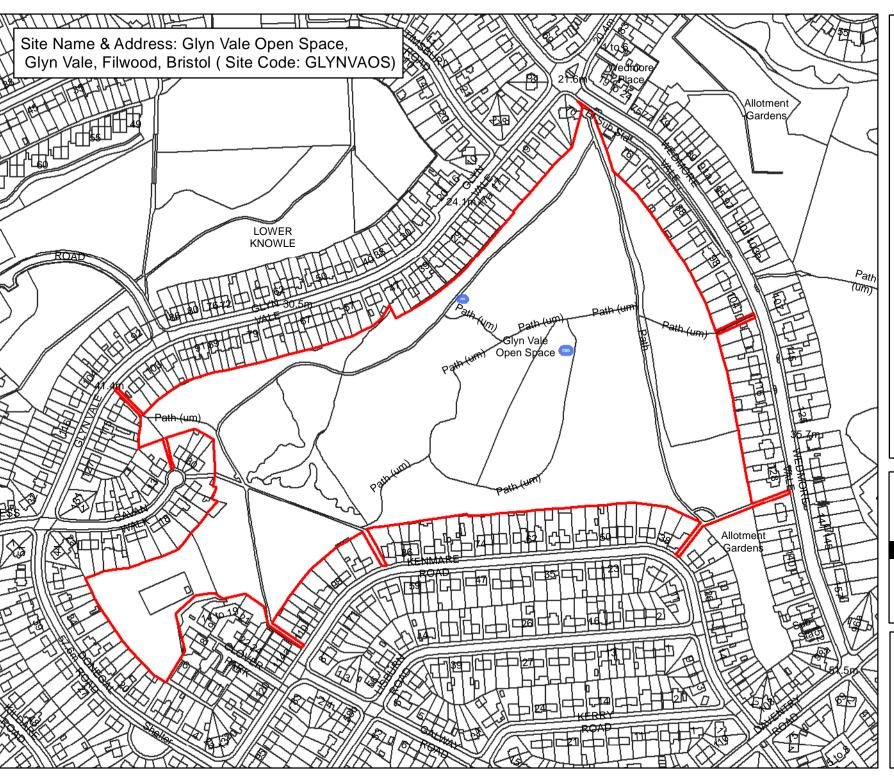
© Crown Copyright and database right 2017.
Ordnance Survey 100023406.

## **BRISTOL PARKS SERVICE**

Scale: @A4 1:4,320 Date: 23/01/2017



**NEIGHBOURHOODS** 



**Bristol Parks** Neighbourhoods

**Byelaws: Fishing** 

Designated Areas.

### Legend



Byelaw Sites



Byelaws - Designated Fishing Areas

The provision of information by Bristol City Council does not imply a right to reproduce or commercially exploit such information without the Council's express prior written permission. Reproduction or commercial exploitation of information provided by the Council without its express permission may be an infringement of

The council is unable to grant permission to reproduce or re-use any material that is the property of third parties.

Permission to reproduce or re-use such material must be obtained from the copyright holders.



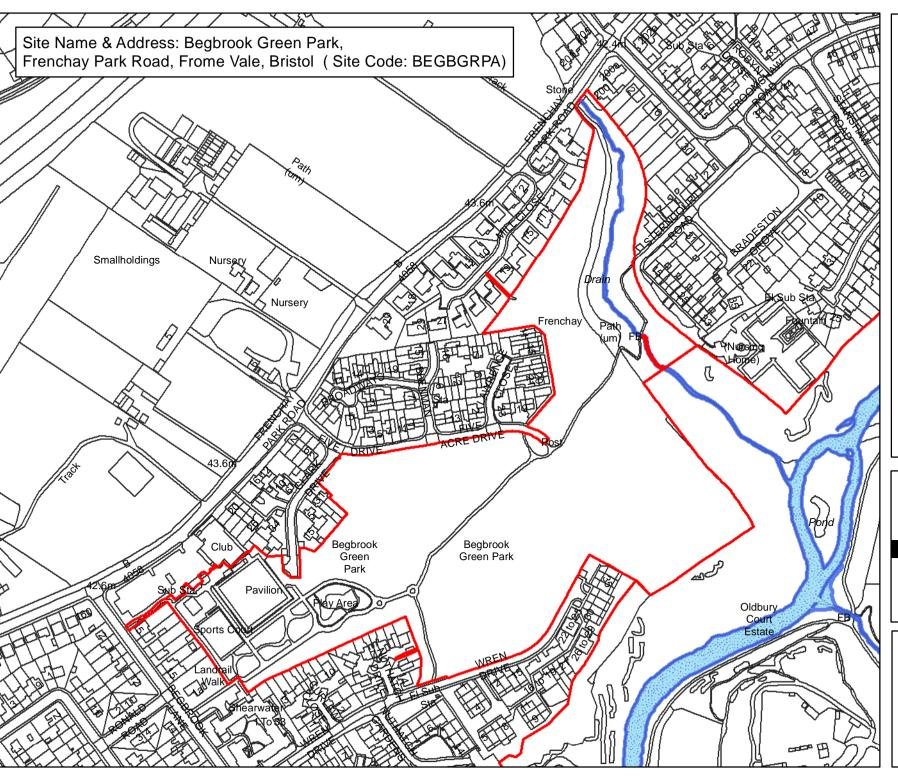
© Crown Copyright and database right 2017.
Ordnance Survey 100023406.

## **BRISTOL PARKS SERVICE**

Scale: @A4 1:2,920 Date: 23/01/2017



NEIGHBOURHOODS



**Bristol Parks** Neighbourhoods

**Byelaws: Fishing** 

Designated Areas.

### Legend



Byelaw Sites



The provision of information by Bristol City Council does not imply a right to reproduce or commercially exploit such information without the Council's express prior written permission. Reproduction or commercial exploitation of information provided by the Council without its express permission may be an infringement of

The council is unable to grant permission to reproduce or re-use any material that is the property of third parties. Permission to reproduce or re-use such material must be obtained from the copyright holders.



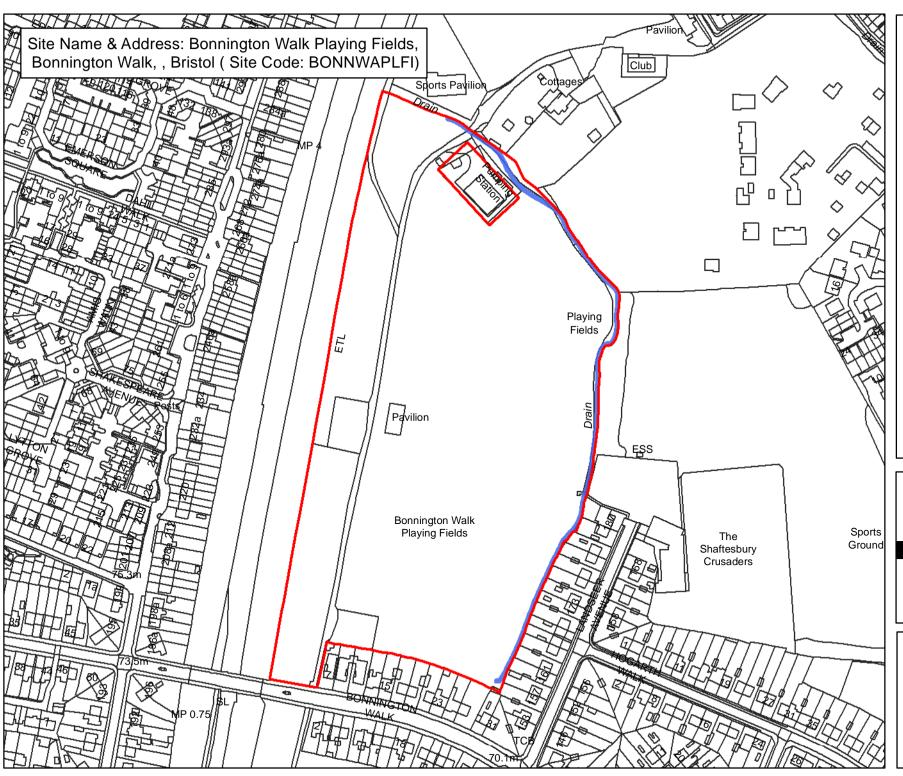
© Crown Copyright and database right 2017. Ordnance Survey 100023406.

## **BRISTOL PARKS SERVICE**

Scale: @A4 1:3,070 Date: 23/01/2017



**NEIGHBOURHOODS** 



Bristol Parks Neighbourhoods

Byelaws: Fishing

Designated Areas.

## Legend

Byelaw Sites



Byelaws - Designated Fishing Areas

The provision of information by Bristol City Council does not imply a right to reproduce or commercially exploit such information without the Council's express prior written permission. Reproduction or commercial exploitation of information provided by the Council without its express permission may be an infringement of copyright.

The council is unable to grant permission to reproduce or re-use any material that is the property of third parties. Permission to reproduce or re-use such material must be obtained from the copyright holders.

© Blom Pictometry 2012



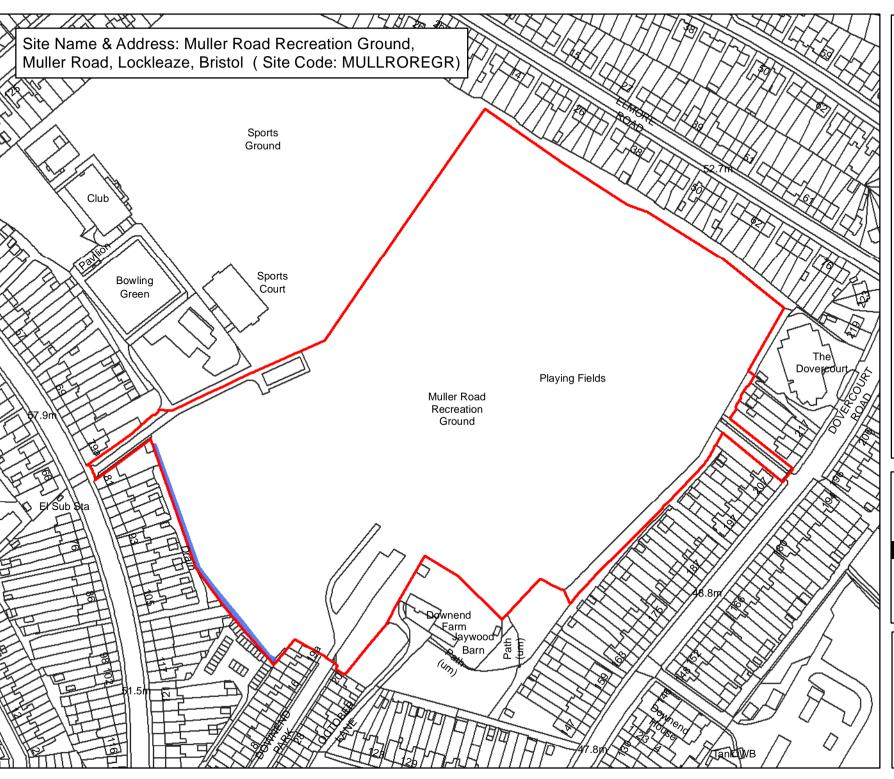
© Crown Copyright and database right 2017. Ordnance Survey 100023406.

## **BRISTOL PARKS SERVICE**

Scale: @A4 1:2,610 Date: 23/01/2017



#### NEIGHBOURHOODS DIRECTORATE



Bristol Parks Neighbourhoods

Byelaws: Fishing

Designated Areas.

### Legend



Byelaw Sites



Byelaws - Designated Fishing Areas

The provision of information by Bristol City Council does not imply a right to reproduce or commercially exploit such information without the Council's express prior written permission. Reproduction or commercial exploitation of information provided by the Council without its express permission may be an infringement of conviolit.

The council is unable to grant permission to reproduce or re-use any material that is the property of third parties.

Permission to reproduce or re-use such material must be obtained from the copyright holders.

© Blom Pictometry 2012



© Crown Copyright and database right 2017. Ordnance Survey 100023406.

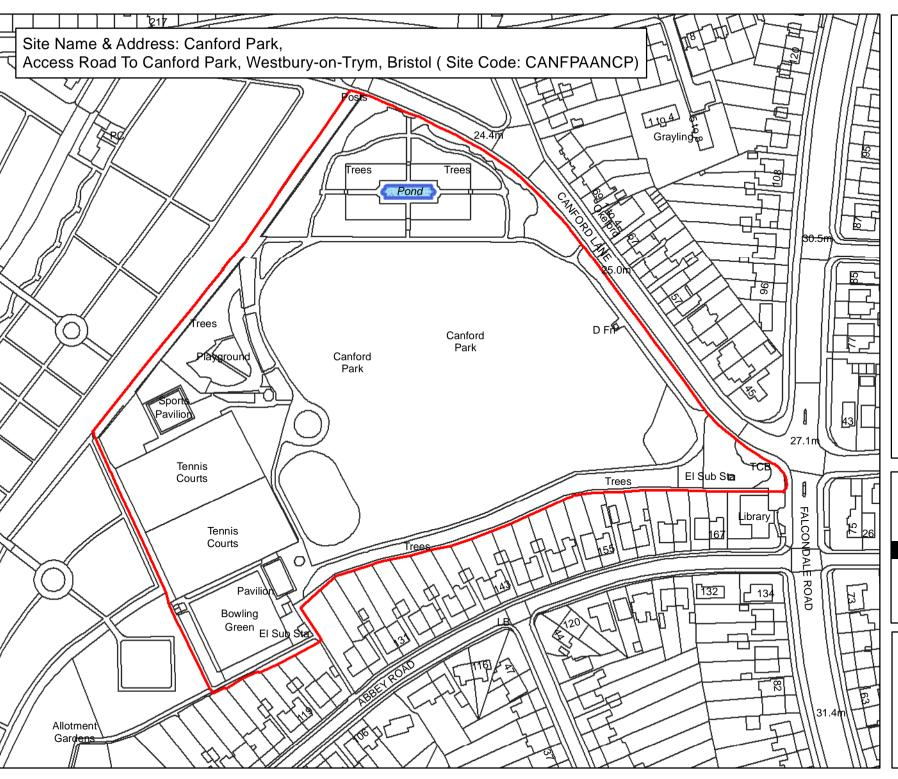
## **BRISTOL PARKS SERVICE**

Scale: @A4 1:2,180 Date: 23/01/2017



NEIGHBOURHOODS DIRECTORATE

Bristol Parks Service St AnnesHouse PO Box 3176 Phone: 0117 922 3719 Bristol City Council bristolparks@bristol.gov.uk/parks



**Bristol Parks** Neighbourhoods

Byelaws: Fishing

Designated Areas.

### Legend



Byelaw Sites



Byelaws - Designated Fishing Areas

The provision of information by Bristol City Council does not imply a right to reproduce or commercially exploit such information without the Council's express prior written permission. Reproduction or commercial exploitation of information provided by the Council without its express permission may be an infringement of

The council is unable to grant permission to reproduce or re-use any material that is the property of third parties.

Permission to reproduce or re-use such material

© Blom Pictometry 2012



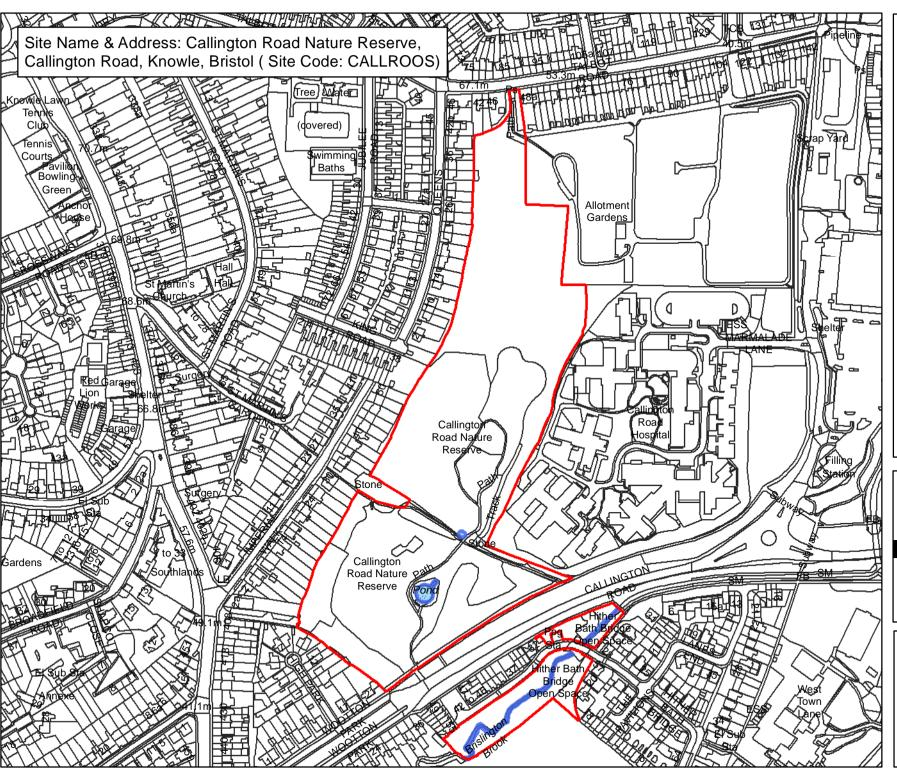
© Crown Copyright and database right 2017. Ordnance Survey 100023406.

## **BRISTOL PARKS SERVICE**

Scale: @A4 1:1.880 Date: 23/01/2017



**NEIGHBOURHOODS** DIRECTORATE



Bristol Parks Neighbourhoods

**Byelaws: Fishing** 

Designated Areas.

### Legend



Byelaw Sites



Byelaws - Designated Fishing Areas

The provision of information by Bristol City Council does not imply a right to reproduce or commercially exploit such information without the Council's express prior written permission. Reproduction or commercial exploitation of information provided by the Council without its express permission may be an infringement of copyright.

The council is unable to grant permission to reproduce or re-use any material that is the property of third parties. Permission to reproduce or re-use such material must be obtained from the copyright holders.



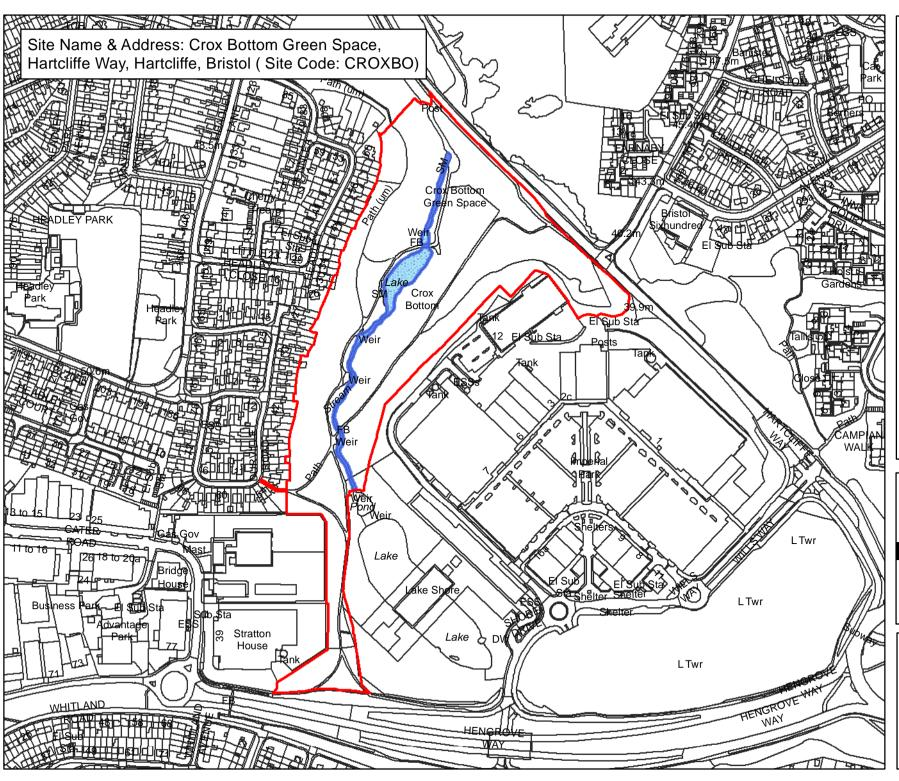
© Crown Copyright and database right 2017. Ordnance Survey 100023406.

### **BRISTOL PARKS SERVICE**

Scale: @A4 1:3,560 Date: 23/01/2017



NEIGHBOURHOODS DIRECTORATE



Bristol Parks Neighbourhoods

Byelaws: Fishing

Designated Areas.

## Legend



Byelaw Sites



Byelaws - Designated Fishing Areas

The provision of information by Bristol City Council does not imply a right to reproduce or commercially exploit such information without the Council's express prior written permission. Reproduction or commercial exploitation of information provided by the Council without its express permission may be an infringement of copyright.

The council is unable to grant permission to reproduce or re-use any material that is the property of third parties. Permission to reproduce or re-use such material must be obtained from the copyright holders.

© Blom Pictometry 2012



© Crown Copyright and database right 2017.
Ordnance Survey 100023406.

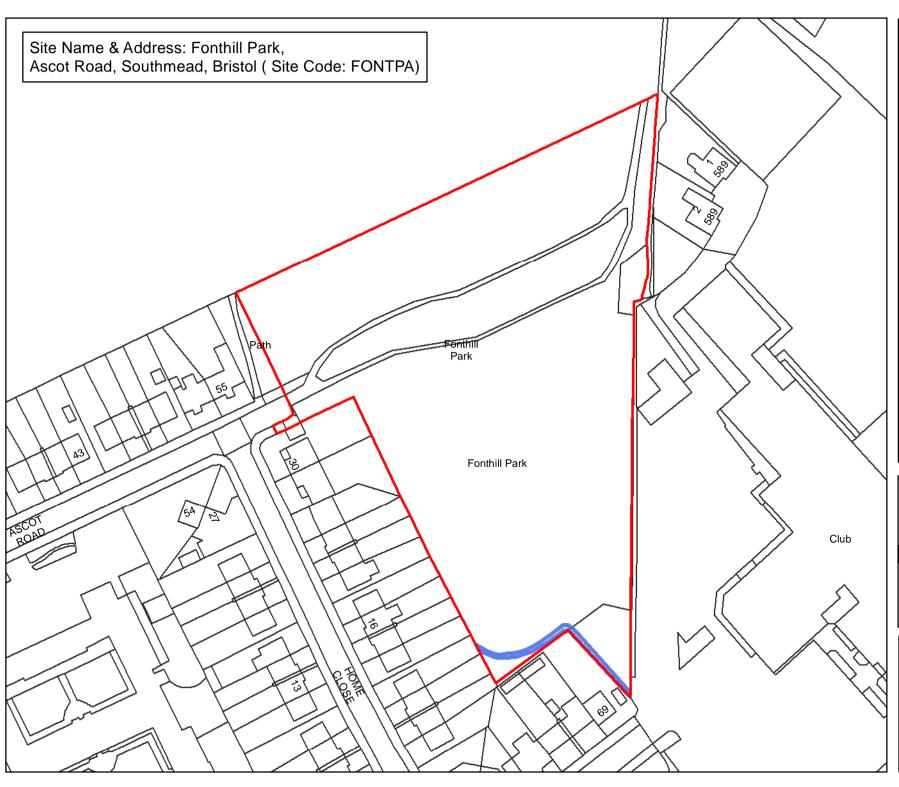
## **BRISTOL PARKS SERVICE**

Scale: @A4 1:4,440 Date: 23/01/2017



NEIGHBOURHOODS DIRECTORATE

Bristol Parks Service St AnnesHouse PO Box 3176 Phone: 0117 922 3719 Phonestol Ity Council bristol Bristol BS3 9FS www.bristol.gov.uk/parks



Bristol Parks Neighbourhoods

Byelaws: Fishing

Designated Areas.

## Legend



Byelaw Sites



Byelaws - Designated Fishing Areas

The provision of information by Bristol City Council does not imply a right to reproduce or commercially exploit such information without the Council's express prior written permission. Reproduction or commercial exploitation of information provided by the Council without its express permission may be an infringement of copyright.

The council is unable to grant permission to reproduce or re-use any material that is the property of third parties.

Permission to reproduce or re-use such material must be obtained from the copyright holders.

© Blom Pictometry 2012



© Crown Copyright and database right 2017. Ordnance Survey 100023406.

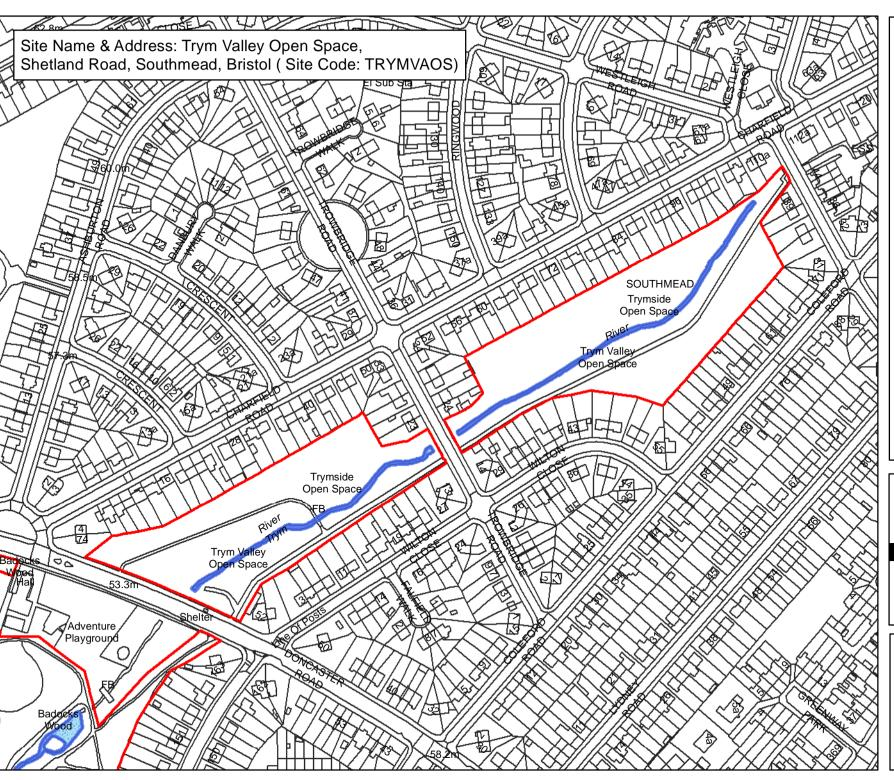
## **BRISTOL PARKS SERVICE**

Scale: @A4 1:1,090 Date: 23/01/2017



NEIGHBOURHOODS DIRECTORATE

Bristol Parks Service St AnnesHouse PO Box 3176 Phone: 0117 922 3719 Phone: bristol Giv Council bristol BS3 9FS www.bristol.gov.uk/parks



**Bristol Parks** Neighbourhoods

**Byelaws: Fishing** 

Designated Areas.

#### Legend



Byelaw Sites

Byelaws - Designated Fishing Areas

The provision of information by Bristol City Council does not imply a right to reproduce or commercially exploit such information without the Council's express prior written permission. Reproduction or commercial exploitation of information provided by the Council without its express permission may be an infringement of

The council is unable to grant permission to reproduce or re-use any material that is the property of third parties. Permission to reproduce or re-use such material must be obtained from the copyright holders.

© Blom Pictometry 2012



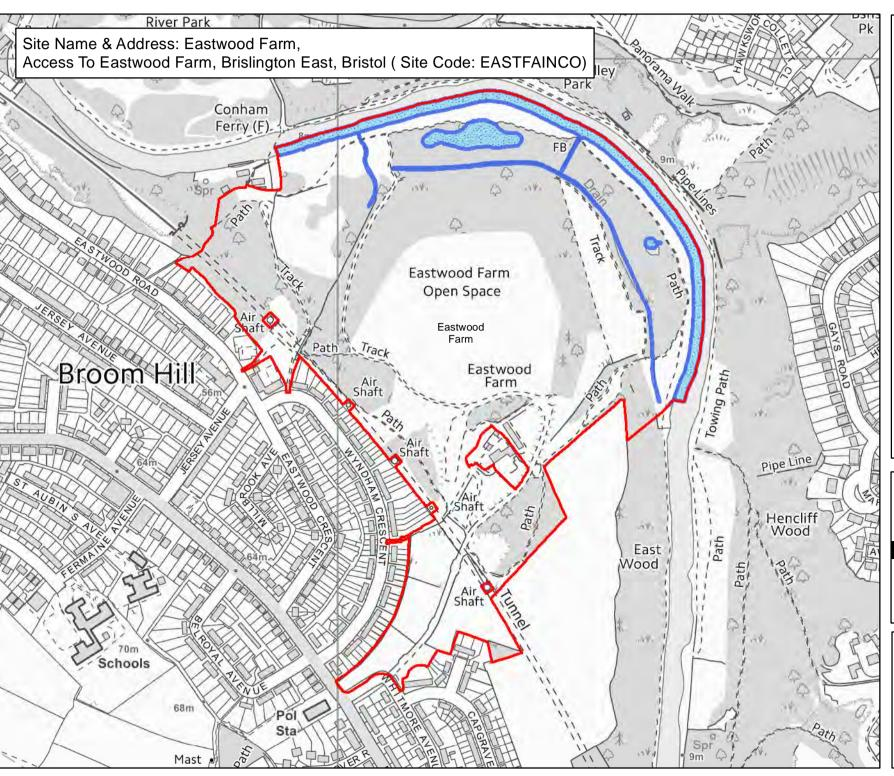
© Crown Copyright and database right 2017. Ordnance Survey 100023406.

### **BRISTOL PARKS SERVICE**

Scale: @A4 1:2,420 Date: 23/01/2017



**NEIGHBOURHOODS** DIRECTORATE



**Bristol Parks** Neighbourhoods

**Byelaws: Fishing** 

Designated Areas.

### Legend

Byelaw Sites

Byelaws - Designated Fishing Areas

The provision of information by Bristol City Council does not imply a right to reproduce or commercially exploit such information without the Council's express prior written permission. Reproduction or commercial exploitation of information provided by the Council without its express permission may be an infringement of

The council is unable to grant permission to reproduce or re-use any material that is the property of third parties.

Permission to reproduce or re-use such material must be obtained from the copyright holders.



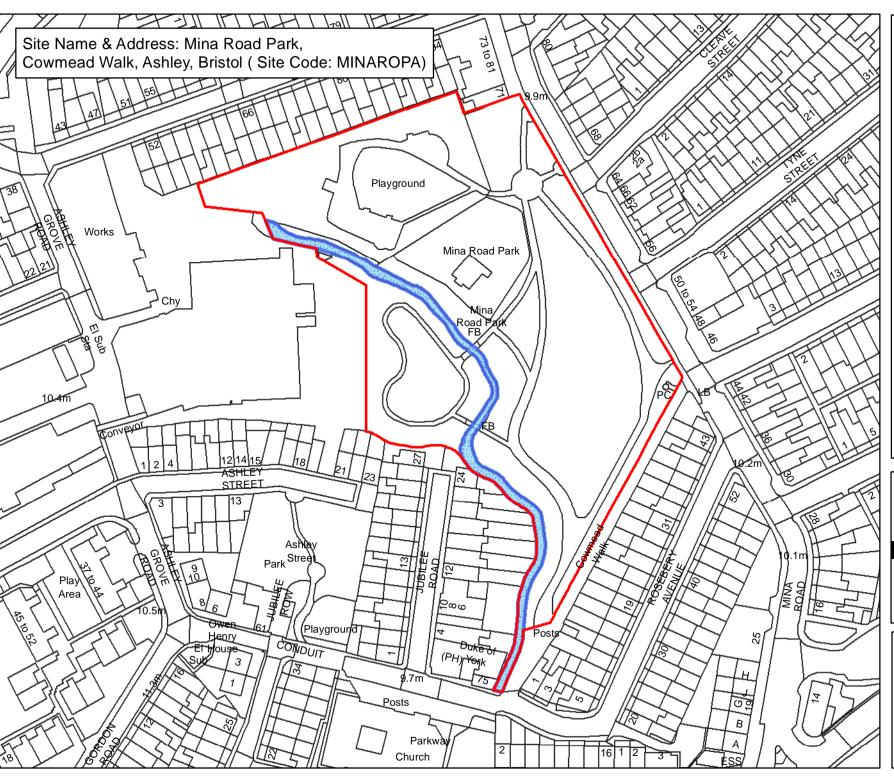
© Crown Copyright and database right 2017. Ordnance Survey 100023406.

## **BRISTOL PARKS SERVICE**

Scale: @A4 1:5,030 Date: 23/01/2017



NEIGHBOURHOODS



**Bristol Parks** Neighbourhoods

**Byelaws: Fishing** 

Designated Areas.

#### Legend



Byelaw Sites



Byelaws - Designated Fishing Areas

The provision of information by Bristol City Council does not imply a right to reproduce or commercially exploit such information without the Council's express prior written permission. Reproduction or commercial exploitation of information provided by the Council without its express permission may be an infringement of copyright.

The council is unable to grant permission to reproduce or re-use any material that is the property of third parties. Permission to reproduce or re-use such material must be obtained from the copyright holders.

© Blom Pictometry 2012



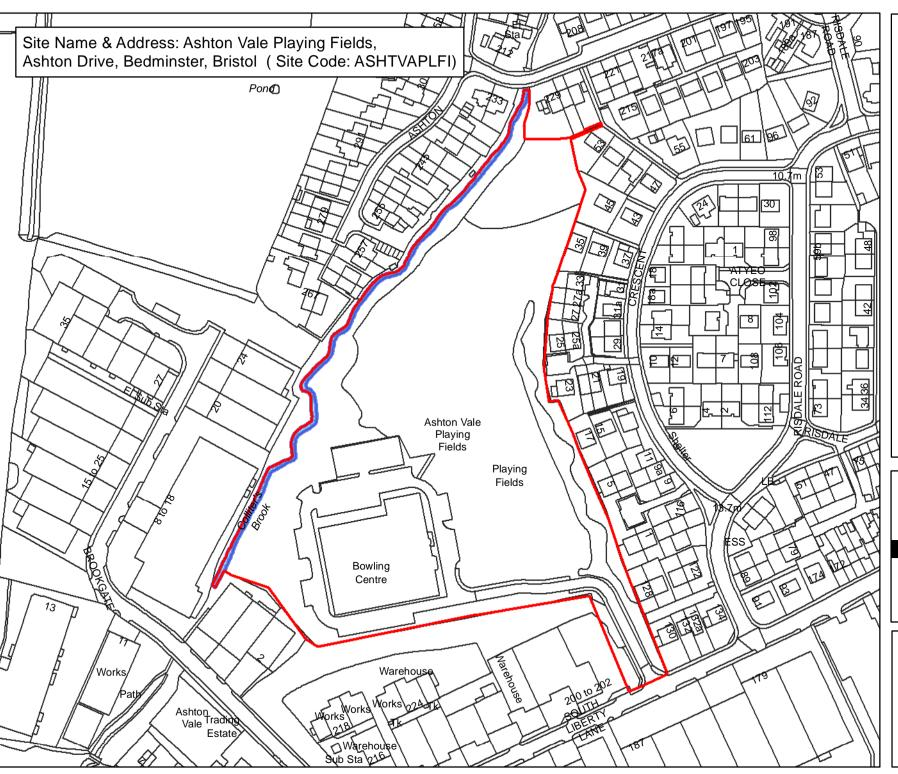
© Crown Copyright and database right 2017. Ordnance Survey 100023406.

### **BRISTOL PARKS SERVICE**

Scale: @A4 1:1,300 Date: 23/01/2017



**NEIGHBOURHOODS** DIRECTORATE



Bristol Parks Neighbourhoods

**Byelaws: Fishing** 

Designated Areas.

### Legend



Byelaw Sites



Byelaws - Designated Fishing Areas

The provision of information by Bristol City Council does not imply a right to reproduce or commercially exploit such information without the Council's express prior written permission. Reproduction or commercial exploitation of information provided by the Council without its express permission may be an infringement of copyright.

The council is unable to grant permission to reproduce or re-use any material that is the property of third parties.

Permission to reproduce or re-use such material

nust be obtained from the copyright hold

© Blom Pictometry 2012



© Crown Copyright and database right 2017. Ordnance Survey 100023406.

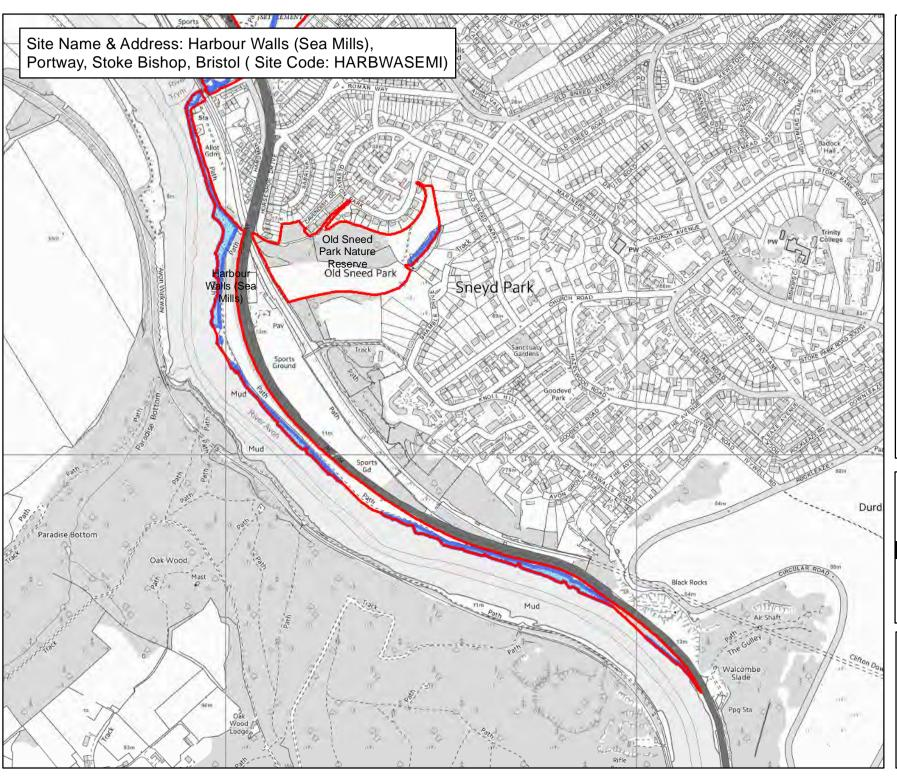
## **BRISTOL PARKS SERVICE**

Scale: @A4 1:2,120 Date: 23/01/2017



NEIGHBOURHOODS DIRECTORATE

Bristol Parks Service St AnnesHouse PO Box 3176 Phone: 0117 922 3719 Phone: bristol Giv Council bristol BS3 9FS www.bristol.gov.uk/parks



Bristol Parks Neighbourhoods

Byelaws: Fishing

Designated Areas.

## Legend

Byelaw Sites

Byelaws - Designated Fishing Areas

The provision of information by Bristol City Council does not imply a right to reproduce or commercially exploit such information without the Council's express prior written permission. Reproduction or commercial exploitation of information provided by the Council without its express permission may be an infringement of copyright.

The council is unable to grant permission to reproduce or re-use any material that is the property of third parties.

Permission to reproduce or re-use such material must be obtained from the copyright holders.

Blom Pictometry 2012



© Crown Copyright and database right 2017.
Ordnance Survey 100023406.

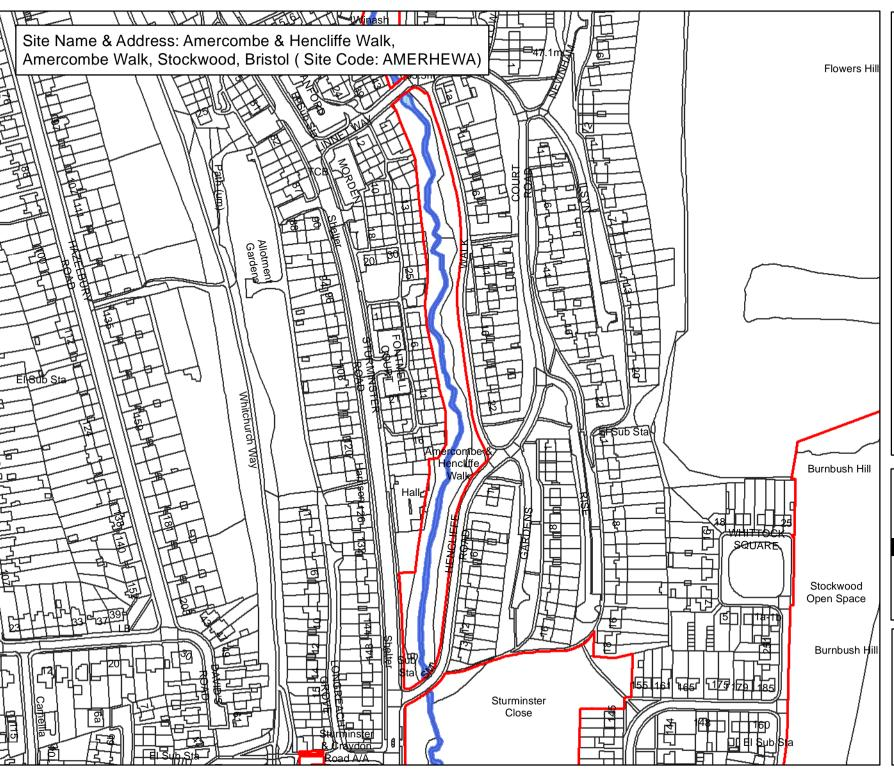
## **BRISTOL PARKS SERVICE**

Scale: @A4 1:9,210 Date: 23/01/2017



NEIGHBOURHOODS DIRECTORATE

Bristol Parks Service St AnnesHouse
PO Box 3176 Phone: 0117 922 3719
Bristol City Council bristol.gav.uk/parks
www.bristol.gov.uk/parks



**Bristol Parks** Neighbourhoods

Byelaws: Fishing

Designated Areas.

#### Legend



Byelaw Sites

Byelaws - Designated Fishing Areas

The provision of information by Bristol City Council does not imply a right to reproduce or commercially exploit such information without the Council's express prior written permission. Reproduction or commercial exploitation of information provided by the Council without its express permission may be an infringement of

The council is unable to grant permission to reproduce or re-use any material that is the property of third parties. Permission to reproduce or re-use such material must be obtained from the copyright holders.

© Blom Pictometry 2012



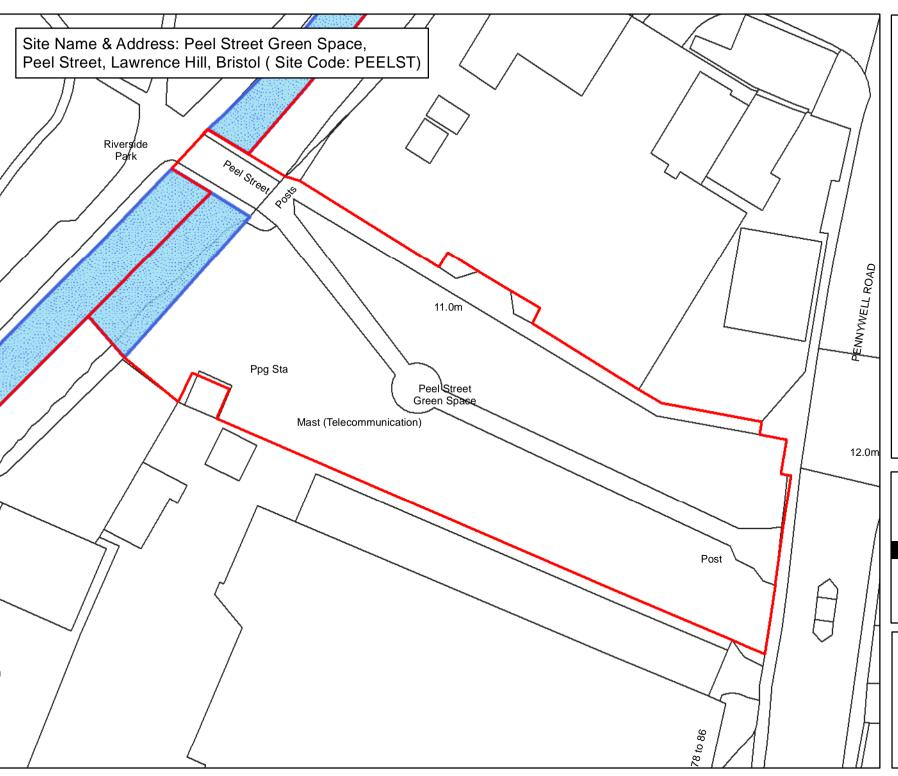
© Crown Copyright and database right 2017. Ordnance Survey 100023406.

### **BRISTOL PARKS SERVICE**

Scale: @A4 1:2.610 Date: 23/01/2017



**NEIGHBOURHOODS** DIRECTORATE



Bristol Parks Neighbourhoods

Byelaws: Fishing

**Designated Areas.** 

## Legend



Byelaw Sites

Byelaw .

Byelaws - Designated Fishing Areas

The provision of information by Bristol City Council does not imply a right to reproduce or commercially exploit such information without the Council's express prior written permission. Reproduction or commercial exploitation of information provided by the Council without its express permission may be an infringement of copyright.

The council is unable to grant permission to reproduce or re-use any material that is the property of third parties.

Permission to reproduce or re-use such material.

Permission to reproduce or re-use such material must be obtained from the copyright holders.

© Blom Pictometry 2012



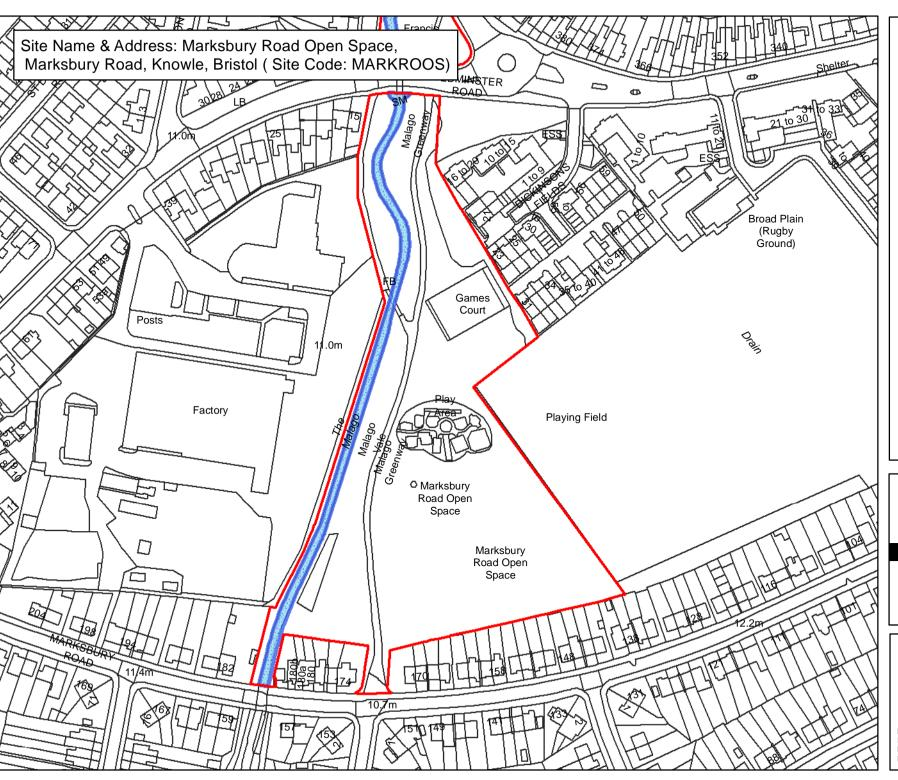
© Crown Copyright and database right 2017. Ordnance Survey 100023406.

## BRISTOL PARKS SERVICE

Scale: @A4 1:570 Date: 23/01/2017



NEIGHBOURHOODS DIRECTORATE



Bristol Parks Neighbourhoods

Byelaws: Fishing

Designated Areas.

### Legend



Byelaw Sites

Byelaws - Designated Fishing Areas

The provision of information by Bristol City Council does not imply a right to reproduce or commercially exploit such information without the Council's express prior written permission. Reproduction or commercial exploitation of information provided by the Council without its express permission may be an infringement of copyright.

The council is unable to grant permission to reproduce or re-use any material that is the property of third parties.

Permission to reproduce or re-use such material

must be obtained from the copyright holders.

© Blom Pictometry 2012



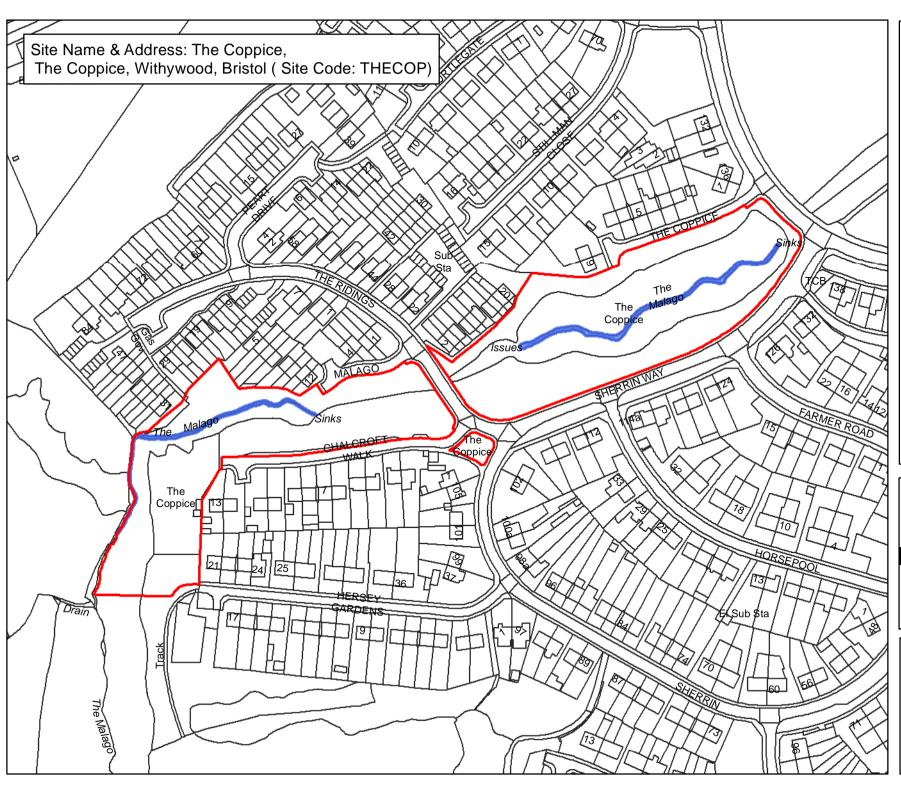
© Crown Copyright and database right 2017.
Ordnance Survey 100023406.

## **BRISTOL PARKS SERVICE**

Scale: @A4 1:1,910 Date: 23/01/2017



NEIGHBOURHOODS DIRECTORATE



Bristol Parks Neighbourhoods

Byelaws: Fishing

**Designated Areas.** 

### Legend



Byelaw Sites



The provision of information by Bristol City Council does not imply a right to reproduce or commercially exploit such information without the Council's express prior written permission. Reproduction or commercial exploitation of information provided by the Council without its express permission may be an infringement of copyright.

The council is unable to grant permission to reproduce or re-use any material that is the property of third parties.

Permission to reproduce or re-use such material

© Blom Pictometry 2012



© Crown Copyright and database right 2017. Ordnance Survey 100023406.

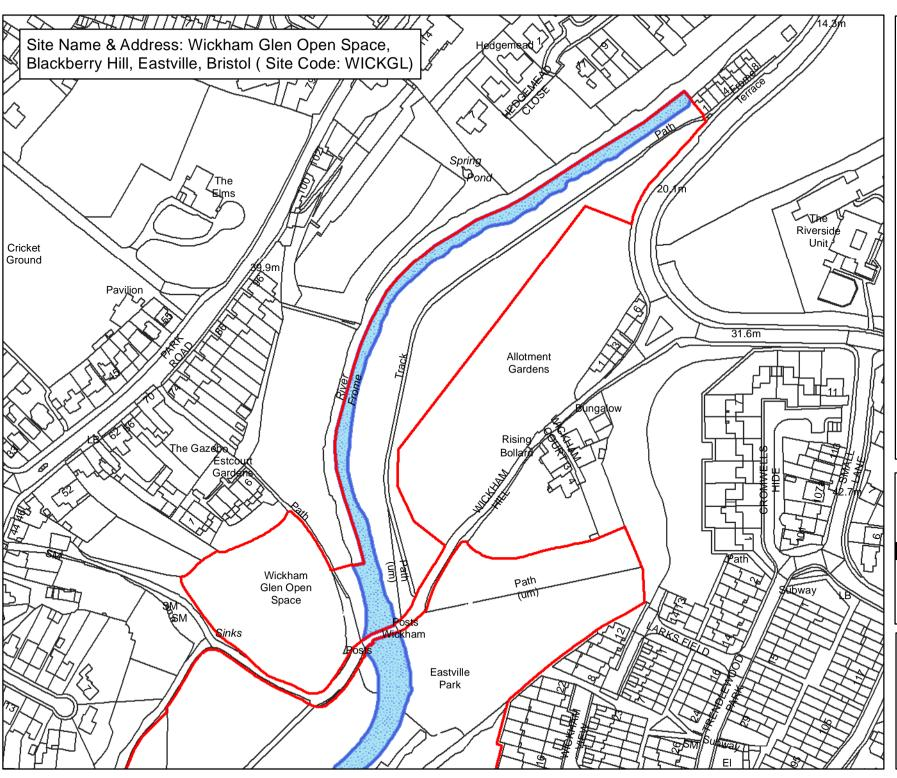
## **BRISTOL PARKS SERVICE**

Scale: @A4 1:1,920 Date: 23/01/2017



NEIGHBOURHOODS DIRECTORATE

Bristol Parks Service St AnnesHouse PO Box 3176 Phone: 0117 922 3719 Pristol City Council Bristol BS3 9FS www.bristol.gov.uk/parks



Bristol Parks Neighbourhoods

Byelaws: Fishing

Designated Areas.

### Legend



Byelaw Sites



Byelaws - Designated Fishing Areas

The provision of information by Bristol City Council does not imply a right to reproduce or commercially exploit such information without the Council's express prior written permission. Reproduction or commercial exploitation of information provided by the Council without its express permission may be an infringement of copyright.

The council is unable to grant permission to reproduce or re-use any material that is the property of third parties.

Permission to reproduce or re-use such material

© Blom Pictometry 2012



© Crown Copyright and database right 2017. Ordnance Survey 100023406.

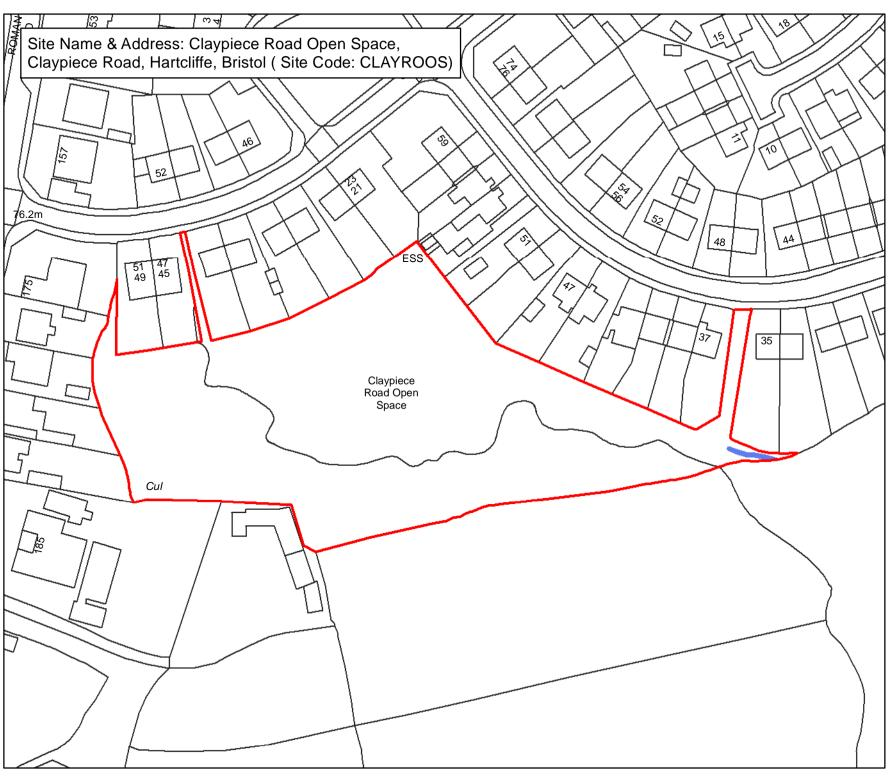
## **BRISTOL PARKS SERVICE**

Scale: @A4 1:2,170 Date: 23/01/2017



NEIGHBOURHOODS DIRECTORATE

Bristol Parks Service St AnnesHouse
PO Box 3176 Phone: 0117 922 3719
Bristol City Council bristol.gav.uk/parks
www.bristol.gov.uk/parks



Bristol Parks Neighbourhoods

Byelaws: Fishing

Designated Areas.

### Legend



Byelaw Sites

Byelaws - Designated Fishing Areas

The provision of information by Bristol City Council does not imply a right to reproduce or commercially exploit such information without the Council's express prior written permission. Reproduction or commercial exploitation of information provided by the Council without its express permission may be an infringement of copyright.

The council is unable to grant permission to reproduce or re-use any material that is the property of third parties.

Permission to reproduce or re-use such material must be obtained from the copyright holders.

© Blom Pictometry 2012



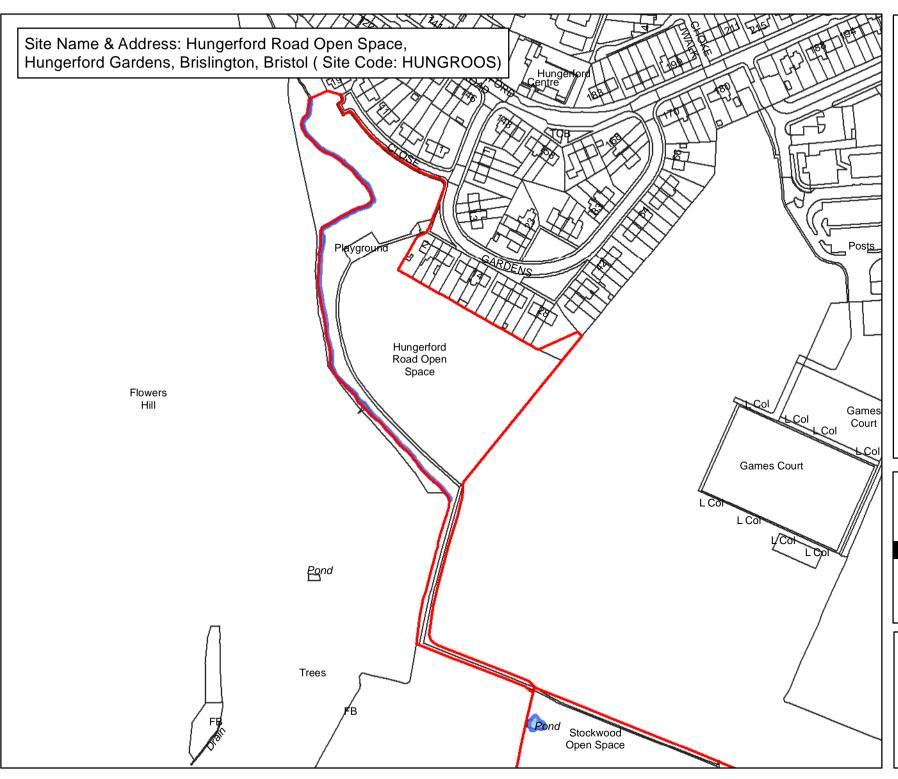
© Crown Copyright and database right 2017. Ordnance Survey 100023406.

## **BRISTOL PARKS SERVICE**

Scale: @A4 1:1,020 Date: 23/01/2017



NEIGHBOURHOODS DIRECTORATE



Bristol Parks Neighbourhoods

Byelaws: Fishing

Designated Areas.

### Legend

Ву

Byelaw Sites

Byelaws - Designated Fishing Areas

The provision of information by Bristol City Council does not imply a right to reproduce or commercially exploit such information without the Council's express prior written permission. Reproduction or commercial exploitation of information provided by the Council without its express permission may be an infringement of copyright.

The council is unable to grant permission to reproduce or re-use any material that is the property of third parties.

Permission to reproduce or re-use such material must be obtained from the copyright holders.

© Blom Pictometry 2012



© Crown Copyright and database right 2017. Ordnance Survey 100023406.

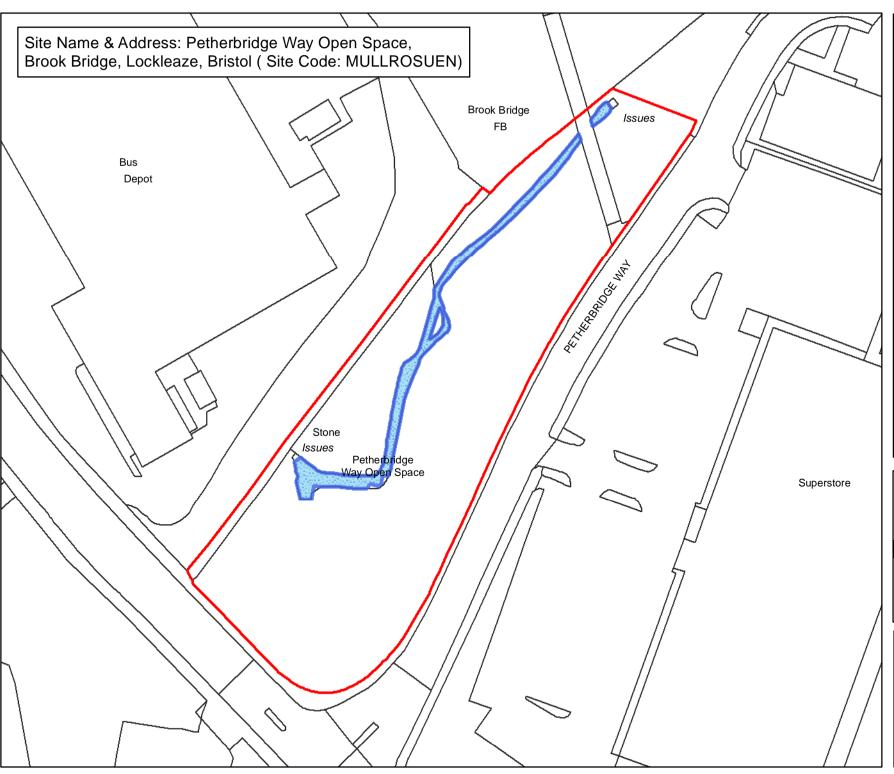
## **BRISTOL PARKS SERVICE**

Scale: @A4 1:2,490 Date: 23/01/2017



NEIGHBOURHOODS DIRECTORATE

Bristol Parks Service St AnnesHouse PO Box 3176 Phone: 0117 922 3719 Phonestol Ity Council bristol Bristol BS3 9FS www.bristol.gov.uk/parks



Bristol Parks Neighbourhoods

Byelaws: Fishing

**Designated Areas.** 

### Legend



Byelaw Sites

Byelaws - Designated Fishing Areas

The provision of information by Bristol City Council does not imply a right to reproduce or commercially exploit such information without the Council's express prior written permission. Reproduction or commercial exploitation of information provided by the Council without its express permission may be an infringement of copyright.

The council is unable to grant permission to reproduce or re-use any material that is the property of third parties.

Permission to reproduce or re-use such material

must be obtained from the copyright holders.

© Blom Pictometry 2012



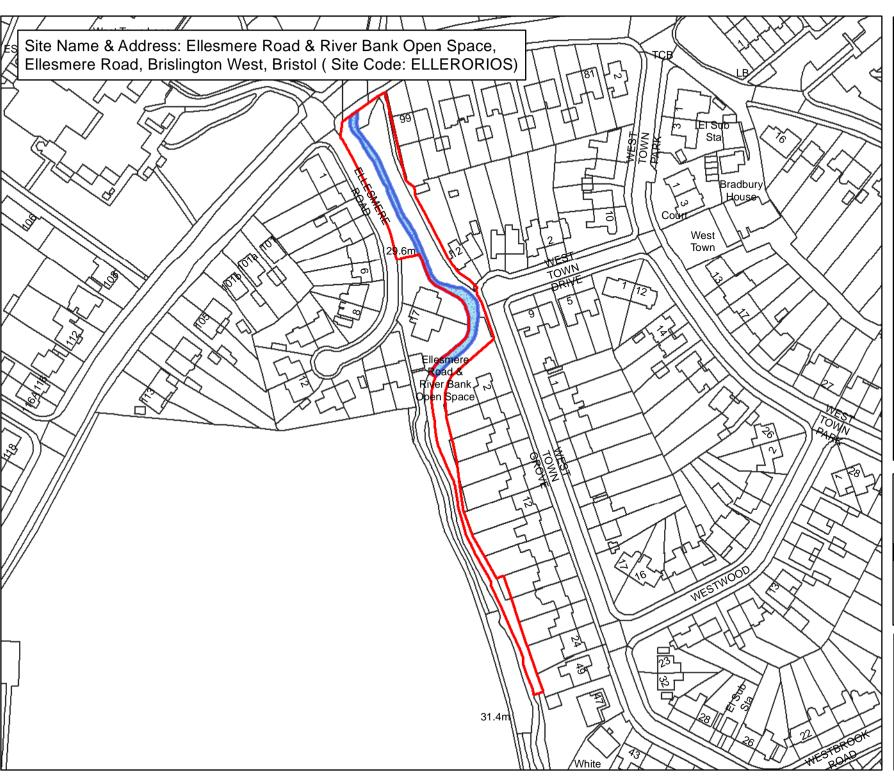
© Crown Copyright and database right 2017. Ordnance Survey 100023406.

## **BRISTOL PARKS SERVICE**

Scale: @A4 1:770 Date: 23/01/2017



NEIGHBOURHOODS DIRECTORATE



**Bristol Parks** Neighbourhoods

Byelaws: Fishing

Designated Areas.

### Legend



Byelaw Sites



Byelaws - Designated Fishing Areas

The provision of information by Bristol City Council does not imply a right to reproduce or commercially exploit such information without the Council's express prior written permission. Reproduction or commercial exploitation of information provided by the Council without its express permission may be an infringement of

The council is unable to grant permission to reproduce or re-use any material that is the property of third parties. Permission to reproduce or re-use such material must be obtained from the copyright holders.

© Blom Pictometry 2012



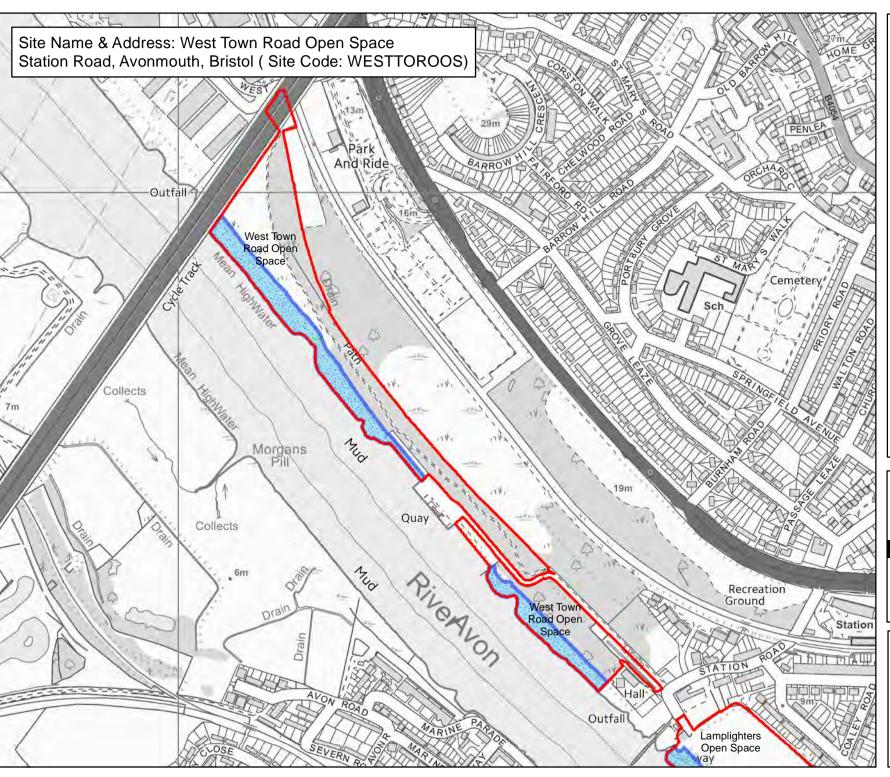
© Crown Copyright and database right 2017. Ordnance Survey 100023406.

## **BRISTOL PARKS SERVICE**

Scale: @A4 1:1.600 Date: 23/01/2017



**NEIGHBOURHOODS** DIRECTORATE



Bristol Parks Neighbourhoods

Byelaws: Fishing

Designated Areas.

### Legend

Ву

Byelaw Sites

Byelaws - Designated Fishing Areas

The provision of information by Bristol City Council does not imply a right to reproduce or commercially exploit such information without the Council's express prior written permission.

Reproduction or commercial exploitation of information provided by the Council without its express permission may be an infringement of copyright.

The council is unable to grant permission to reproduce or re-use any material that is the property of third parties. Permission to reproduce or re-use such material must be obtained from the copyright holders.

iust be obtained from the copyrig



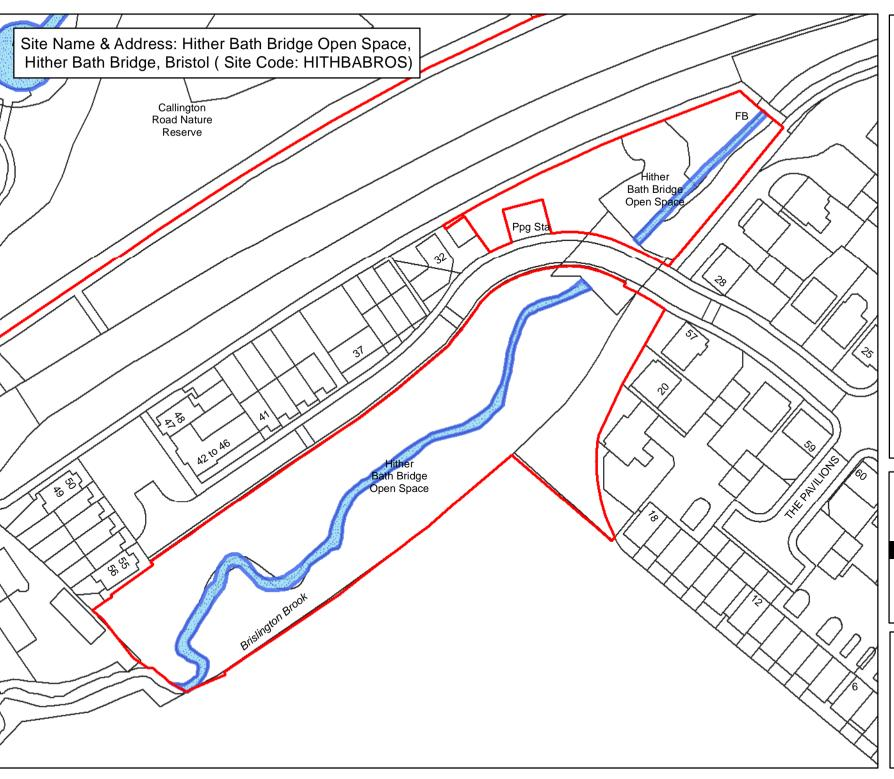
© Crown Copyright and database right 2017.
Ordnance Survey 100023406.

## **BRISTOL PARKS SERVICE**

Scale: @A4 1:5,320 Date: 23/01/2017



NEIGHBOURHOODS DIRECTORATE



Bristol Parks Neighbourhoods

Byelaws: Fishing

Designated Areas.

## Legend



Byelaw Sites



Byelaws - Designated Fishing Areas

The provision of information by Bristol City Council does not imply a right to reproduce or commercially exploit such information without the Council's express prior written permission. Reproduction or commercial exploitation of information provided by the Council without its express permission may be an infringement of copyright.

The council is unable to grant permission to reproduce or re-use any material that is the property of third parties.

Permission to reproduce or re-use such material must be obtained from the copyright holders.

© Blom Pictometry 2012



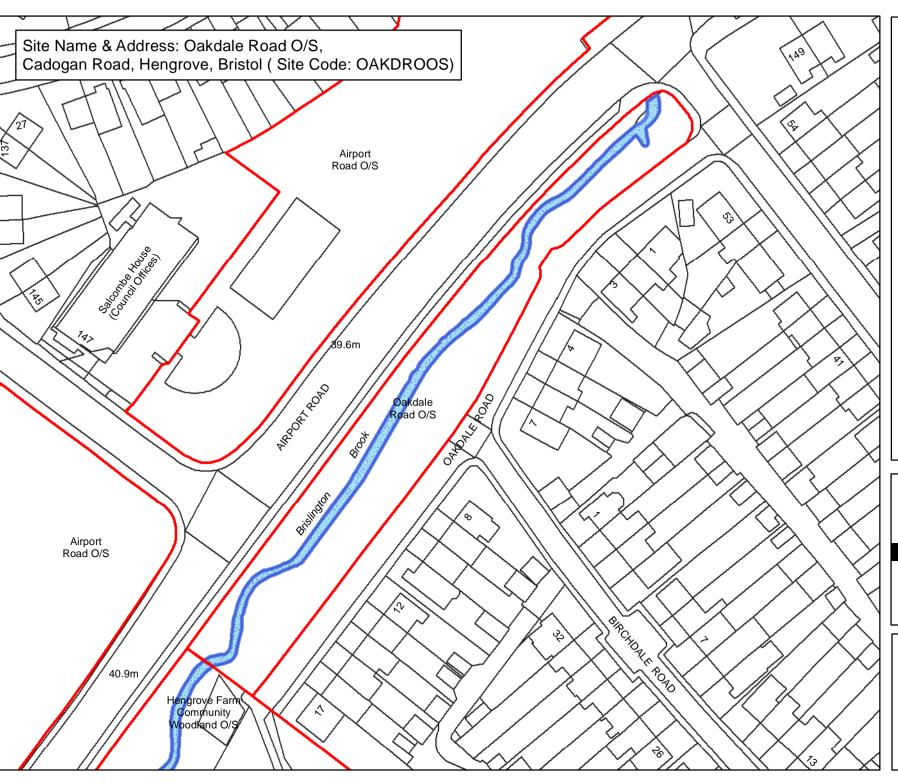
© Crown Copyright and database right 2017. Ordnance Survey 100023406.

## **BRISTOL PARKS SERVICE**

Scale: @A4 1:930 Date: 23/01/2017



**NEIGHBOURHOODS** DIRECTORATE



Bristol Parks Neighbourhoods

Byelaws: Fishing

Designated Areas.

### Legend



Byelaw Sites

Byelaws - Designated Fishing Areas

The provision of information by Bristol City Council does not imply a right to reproduce or commercially exploit such information without the Council's express prior written permission. Reproduction or commercial exploitation of information provided by the Council without its express permission may be an infringement of copyright.

The council is unable to grant permission to reproduce or re-use any material that is the property of third parties.

Permission to reproduce or re-use such material must be obtained from the copyright holders.

© Blom Pictometry 2012



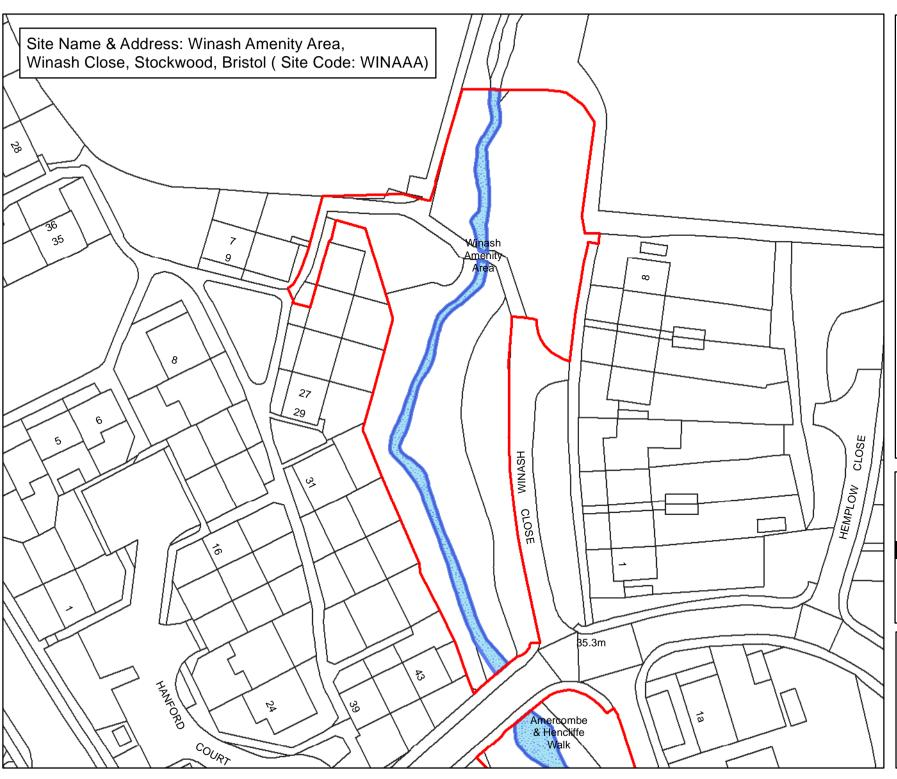
© Crown Copyright and database right 2017. Ordnance Survey 100023406.

## **BRISTOL PARKS SERVICE**

Scale: @A4 1:900 Date: 23/01/2017



NEIGHBOURHOODS DIRECTORATE



**Bristol Parks** Neighbourhoods

Byelaws: Fishing

Designated Areas.

## Legend



Byelaw Sites

Byelaws - Designated Fishing Areas

The provision of information by Bristol City Council does not imply a right to reproduce or commercially exploit such information without the Council's express prior written permission. Reproduction or commercial exploitation of information provided by the Council without its express permission may be an infringement of copyright.

The council is unable to grant permission to reproduce or re-use any material that is the property of third parties. Permission to reproduce or re-use such material must be obtained from the copyright holders.

© Blom Pictometry 2012



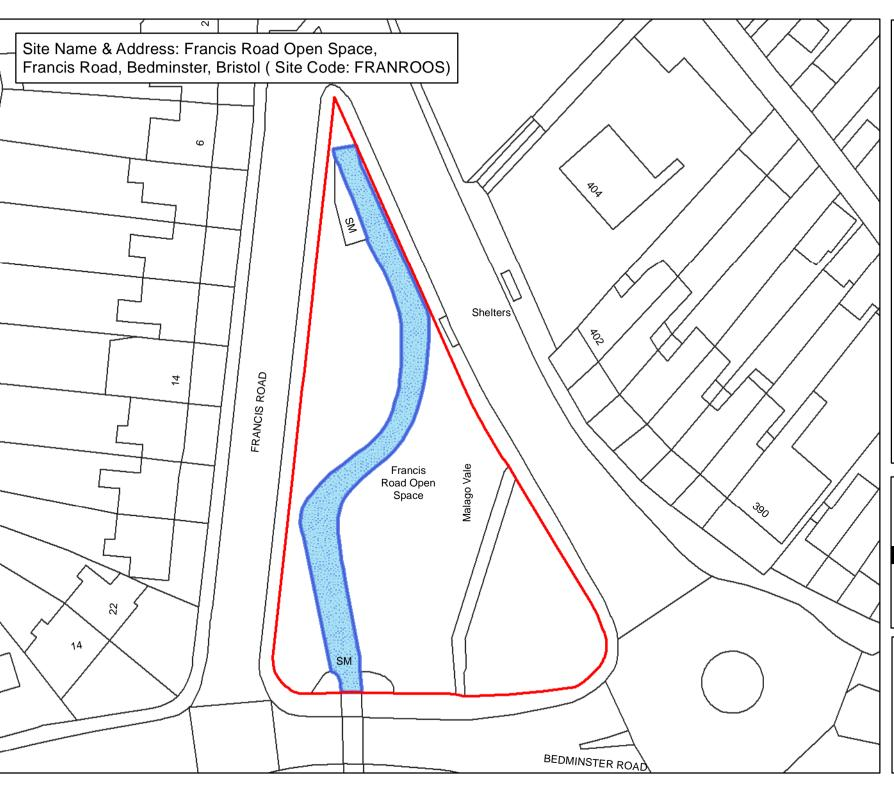
© Crown Copyright and database right 2017. Ordnance Survey 100023406.

## **BRISTOL PARKS SERVICE**

Scale: @A4 1:680 Date: 23/01/2017



**NEIGHBOURHOODS** DIRECTORATE



Bristol Parks Neighbourhoods

Byelaws: Fishing

Designated Areas.

## Legend



Byelaw Sites

Byelaws - Designated Fishing Areas

The provision of information by Bristol City Council does not imply a right to reproduce or commercially exploit such information without the Council's express prior written permission. Reproduction or commercial exploitation of information provided by the Council without its express permission may be an infringement of

The council is unable to grant permission to reproduce or re-use any material that is the property of third parties. Permission to reproduce or re-use such material must be obtained from the copyright holders.

© Blom Pictometry 2012



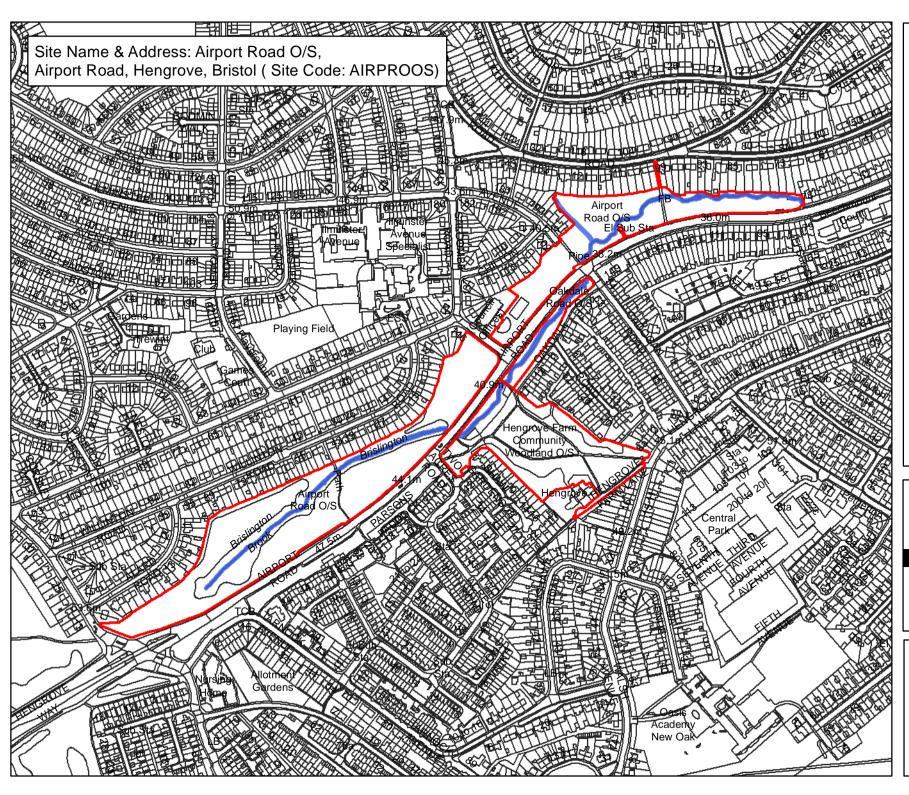
© Crown Copyright and database right 2017. Ordnance Survey 100023406.

## **BRISTOL PARKS SERVICE**

Scale: @A4 1:540 Date: 23/01/2017



**NEIGHBOURHOODS** DIRECTORATE



Bristol Parks Neighbourhoods

Byelaws: Fishing

Designated Areas.

### Legend



Byelaw Sites

Byelaws - Designated Fishing Areas

The provision of information by Bristol City Council does not imply a right to reproduce or commercially exploit such information without the Council's express prior written permission. Reproduction or commercial exploitation of information provided by the Council without its express permission may be an infringement of copyright.

The council is unable to grant permission to reproduce or re-use any material that is the property of third parties. Permission to reproduce or re-use such material must be obtained from the copyright holders.

Blom Pictometry 2012



© Crown Copyright and database right 2017.
Ordnance Survey 100023406.

## **BRISTOL PARKS SERVICE**

Scale: @A4 1:4,910 Date: 23/01/2017



#### NEIGHBOURHOODS DIRECTORATE

Bristol Parks Service St AnnesHouse PO Box 3176 Phone: 0117 922 3719 Bristol City Council bristol Br3 9FS www.bristol.gov.uk/parks